The Common Alerting Protocol for Early Warning Systems



presented by Eliot Christian <Eliot.J.Christian@alert-hub.org>



Thursday, 13 October 2022

WSIS&SDG TalkX - ICTs for Disaster Risk Reduction



Breaking News: A Flood is Coming



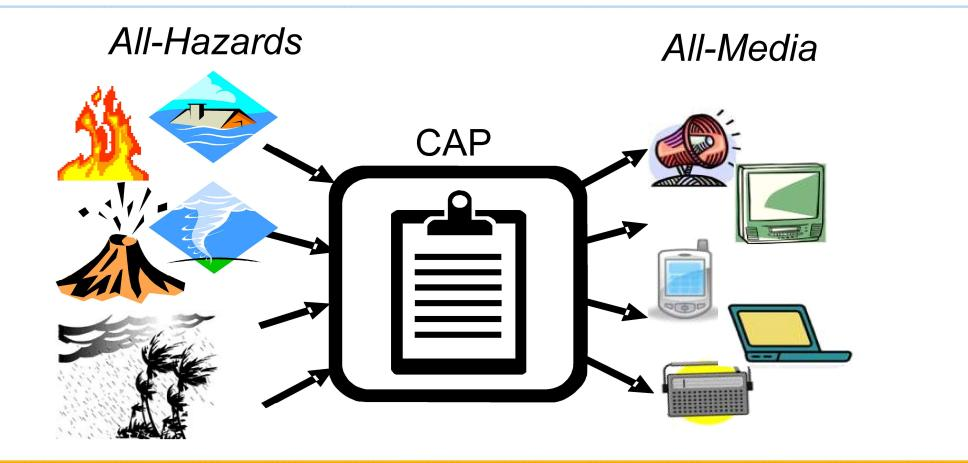


The Key Facts

- What is the emergency?
- Where is the affected area?
- How soon do we need to act?
- How bad will it be?
- How certain are the experts?
- What should we do?



CAP Carries Key Facts





A CAP Alert is like a News Article

. . .

News Article

Headline

Dateline

Byline

Body of the Article

CAP Alert

Headline

Sent Onset Expires

Sender Contact

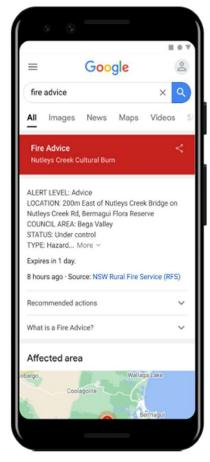
Category Description Instruction

Urgency Severity Certainty

AreaDescription AreaPolygon



Google Crisis Response



Search



Maps



iOS Notifications



Android Notifications

INCAP

CAP Alerts to In-vehicle Navigation Systems

TPEG2 Emergency **Alerts and Warnings** (EAW)

Traveller Information Services Association (TISA) picture from **TISA Press Release** (Sep 2021)



Danger announcement: Fire Hazard Avoid the area, get information from the media An der Fähre Source: Feuerwehr München Forstweg 0 Schlosspark Rerouting notification ------Alternate route calculated: avoids danger area Am Isarberg N



https://alerts.weather.gov/cap/wwaatmget.php?x=CAC037&y=1



Local forecast by "City, St" City, St Go Sign-up for Email Alerts XML RSS Feeds Warnings Current By State/County... UV Alerts Observations Radar Satellite Snow Cover Surface Weather... Observed Precip Forecasts Local Graphical Aviation Marine Hurricanes Severe Weather Space Weather Fire Weather Text Bulletins By State By Message Type National Forecast Models Numerical Models Statistical Models... MOS Prod **GFS-LAMP Prod**

TORE

National Oceanic and Atmospheric Administration's

National Weather Service

Site Map NewsOrganization

Search

🕑 NWS 💭 All NOAA Go

weather.gov

Home >

NWS Public Alerts in XML/CAP v1.1 and ATOM Formats

Overview

This page provides access to NWS watches, warnings, advisories, and other similar products in the Common Alerting Protocol (CAP) and Atom Syndication Format (ATOM).

Use of ATOM and CAP with Traditional and Emerging Technologies

NWS CAP and ATOM feeds can be used to launch Internet messages, trigger alerting systems, feed mobile device (e.g., cell phone/smart phone and tablet) applications, news feeds, television text captions, highway sign messages, and synthesized voice over automated telephone calls or radio broadcasts.

The ATOM and CAP feeds are updated about every two minutes.

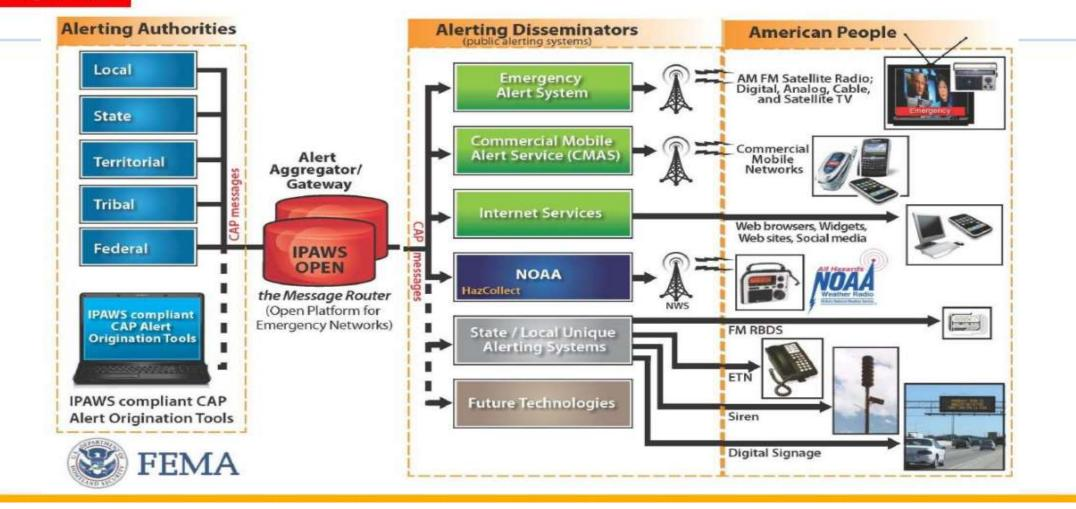
More information on NWS CAP and ATOM feeds is available in the Service Description Document for NWS Watches, Warnings, and Advisories using CAP and ATOM based Formats.

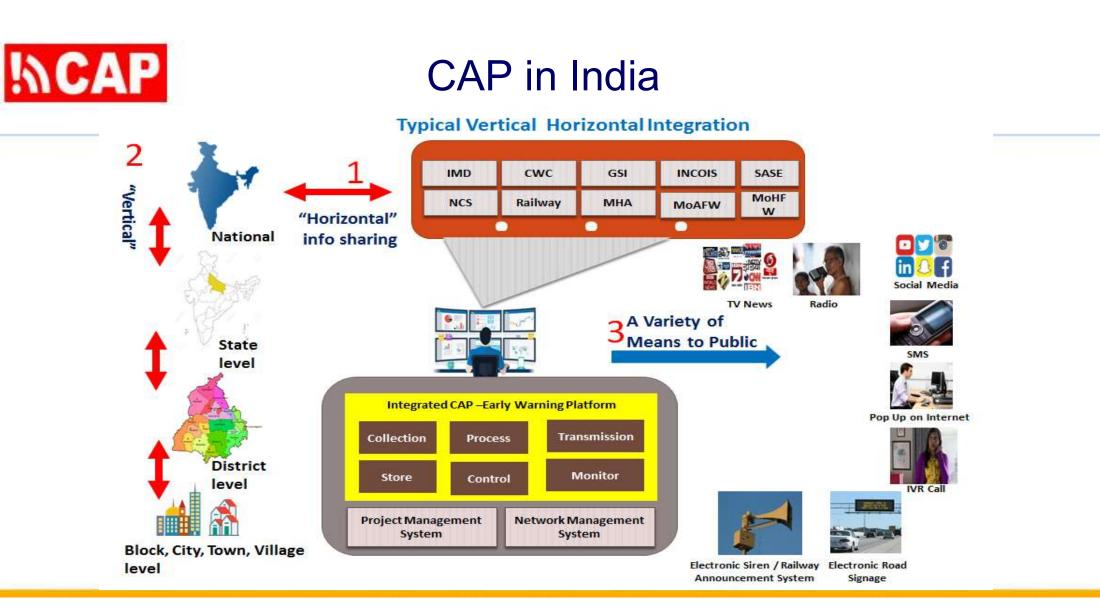
AICIDIFIG|H|||K|L|M|N|O|P|R|S|T|U|V|W|-U.S.-

State (Zone List County List)	ATOM
National (all)	ATOM
Alabama (Zone List County List)	MOTATOM
Alaska (Zone List County List)	MOTATOM
America Samoa (Zone List County List)	C.A.TOM
Arizona (Zone List County List)	E ATOM
Arkansas (Zone List County List)	MOTAL
California (Zone List County List)	MOTATOM
Colorado (Zone List County List)	EN STON

https://alerts.weather.gov/cap/us.php?x=0

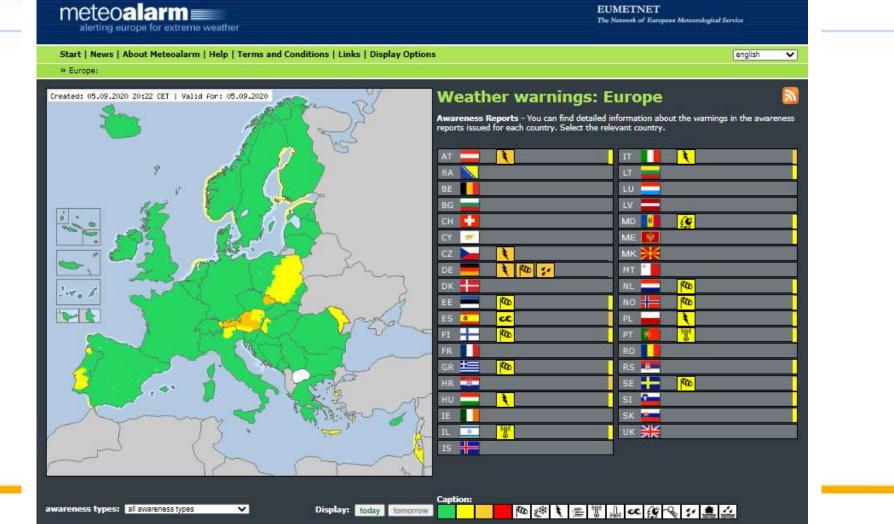
U.S. Integrated Public Alert and Warning System (IPAWS)







MeteoAlarm (Europe)



12



CAP Alert Hubs

- Each CAP Alert Hub aggregates published CAP alerts and republishes them to its own audience
- CAP Alert Hubs provide only a copy of the alert; they <u>do not</u> have the role of an alerting authority
- Global examples: AccuWeather, Google Public Alerts, IFRC Alert Hub, MeteoBlue, Windy.com, WMO Alert Hub...



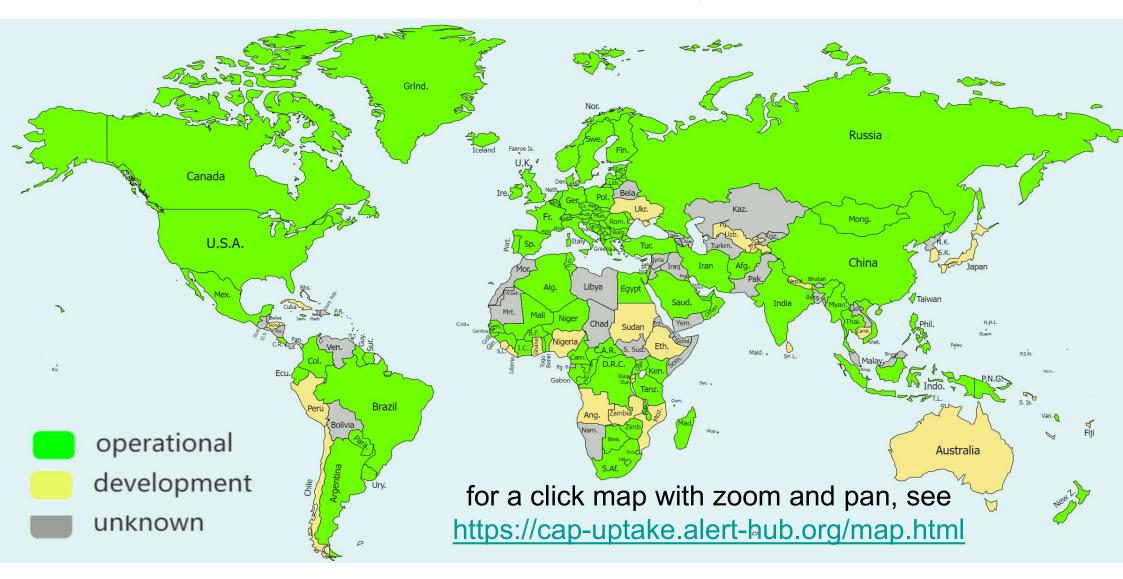
Register of Alerting Authorities http://www.wmo.int/alertingorg

Print 🛄 Bookmark	c 🔝 RSS or ATOM 🛨 🔽 Zoom 🛅 Share 💭 Recomi	mend 🌅 GMap				Save	page a	S PDF
	World Meteorological Organization Working together in weather, climate and water					WMO Se	earch	
	HOME	CONTACT US	TOPICS	LINKS	UN SYSTEM	FAQs	HELP	

Public Weather Services established this register of information about alerting authorities as identified by Members. For questions, please contact us. This page is using nested navigation, but is available without frames as well. Select a country to get started.

		thorities by WMO Memb		
			o the <u>RSS</u> or <u>ATOM</u> news feed	
C Afghanistan	C Albania	C Algeria	○ Angola	C Antigua and Barbuda
O Argentina	C Armenia	○ Australia	C Austria	C Azerbaijan
© Bahamas	C Bahrain	© Bangladesh	C Barbados	C Belarus
C Belgium	C Belize	C Benin	C Bhutan	C Bolivia
C Bosnia and Herzegovina	C Botswana	C Brazil	C Brunei Darussalam	C Bulgaria
O Burkina Faso	C Burundi	C Cambodia	C Cameroon	C Canada
C Cape Verde	C Central African Republic	Chad	C Chile	C China
C Colombia	C Comoros	C Congo	Cook Islands	Costa Rica
C Cote d'Ivoire	C Croatia	C Cuba	C Cyprus	C Czech Republic
C Democratic Decembra	C Deserves	C DOLLAR	Comining	C Deministre Deministre

CAP Implementation by Nation



Call to Action on Emergency Alerting

International organizations, international NGOs, and international companies involved in emergency alerting are urged to endorse the Call to Action on Emergency Alerting:

To scale up efforts to ensure that by 2025 all countries have the capability for effective, authoritative emergency alerting that leverages the Common Alerting Protocol (CAP), suitable for all media and all hazards.





Free Tool for CAP Alert Creation and Publishing

https://cap.alert-hub.org

sender nower-	
Period Ipower	outage@en.sig-ge.ch Contact SIG Geneva (power outage)
msgType Alert	scope Public 💌 language en 💌
status Test	category Infra responseType
event power fail	lure
urgency Imme	diate 💌 severity Minor 💌 certainty Observed 💌
sent 2016-05-0	5T11:56:13-00:00 expires
Text templates	for headline, description, instruction.
headline	
Electrical po	ower failure at Geneva, airport to lake and river.
description	
	ort to lake and river, is experiencing power buildings and facilities are affected.
instruction	
	There is no need for an evacuation. Drive traffic lights might be off. Turn off air
	and heavy machinery. Follow instructions from
local authori	ties and listen to news media for further
information.	La Contra C
areaDesc	
Geneva, airpo	ort to lake and river
circle	polygon
an Vinte na a	46.201,6.052 46.202,6.163 46.25,6.154 46.252,6.124
lat,long <space></space>	
Draw polygon	Delete polygon Draw circle Delete circle
and the second se	
Map Satellite	
1	
Map Satellite	Ornex Collex-Bossy
A	D78 D1005
1	DT8 D1005
D78A	D78 D1005 D78F Ferney-Voltaire Bellevue
D78A	D78 D1005 D78F Ferney-Voltaire Bellevue Collon
D78A Préves	D78 D1005 Ferney-Voltaire Bellevue Collon
D78A Préves 78A s-Pouilly	D78 D78F Ferney-Voltaire Ssin-Moëns D35 Pregny-Chambesy
D78A Préves	D78 D78F Ferney-Voltaire Ssin-Moëns D35 Pregny-Chambesy
D78A Préves 78A s-Pouilly	D78 D1005 D78 Ferney-Voltaire Bellevue Collon 035 Genève Aéropott +
D78A Préves 78A s-Pouilly	Dras Dras Ferney-Voltaire Ssin-Moëns Ferney-Voltaire Genève Aéropert + Grand-Saconnex
DTBA Prèves 78A s-Pouilly 884	Dras Dras Ferney-Voltaire ssin-Moëns Genève Aéroport + Grand-Saconnex Meyrin Cologny
DTBA Prèves 78A s-Pouilly 884	Drae Drae Ferney-Voltaire Bellevue Collion Pregny-Chambesy Genève Aéroport + Grand-Saconnex Meyrin Cologny
DTBA Prèves 78A s-Pouilly 884	Dras Dras Ferney-Voltaire ssin-Moëns Genève Aéroport + Grand-Saconnex Meyrin Cologny
D78A Préves 78A s-Pouilly	Drae Drae Ferney-Voltaire Bellevue Collion Pregny-Chambesy Genève Aéroport + Grand-Saconnex Meyrin Cologny
D78A Prèves 76A s-Pouilly 884	Drae Drae Ferney-Voltaire Bellevue Collon Pregny-Chambésy Grand-Saconnex Meyrin Cologny Cologny Cologny Cologny
Préves 78A s-Pouilly 884 Satigny	Drae Drae Ferney-Voltaire Bellevue Collon Pregny-Chambésy Grand-Saconnex Meyrin Cologny
Préves 78A s-Pouilly 884 Satigny	Drae Drae Ferney-Voltaire Bellevue Collon Pregny-Chambésy Grand-Saconnex Meyrin Cologny



Explore Further

Some videos about CAP:Animation, created by IFRCYouTube(2 m 40 s)Volcano alertYouTube(1 m 23 s)Introduction to CAPYouTube(15 m)CAP for Broadcastersdrrhub.org/learn-cap.php(40 m)

CAP Training and other matters – contact Eliot Christian <u>eliot.j.christian@alert-hub.org</u>