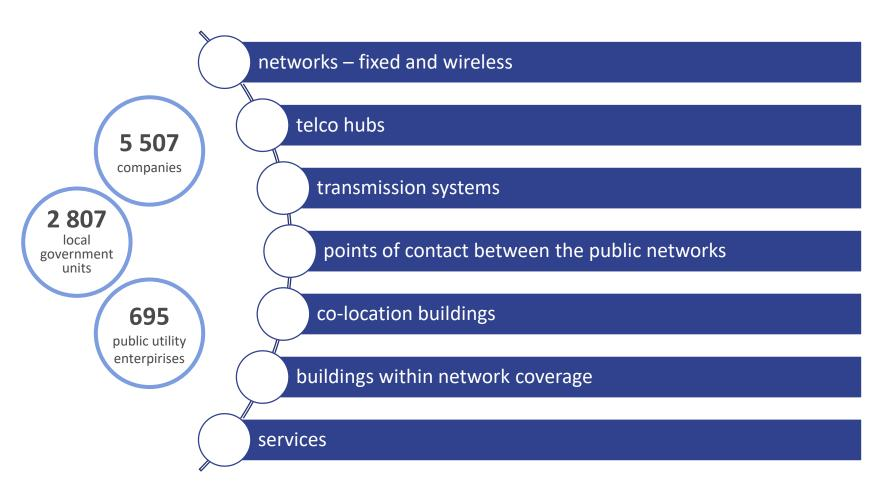


Infrastructure and services mapping

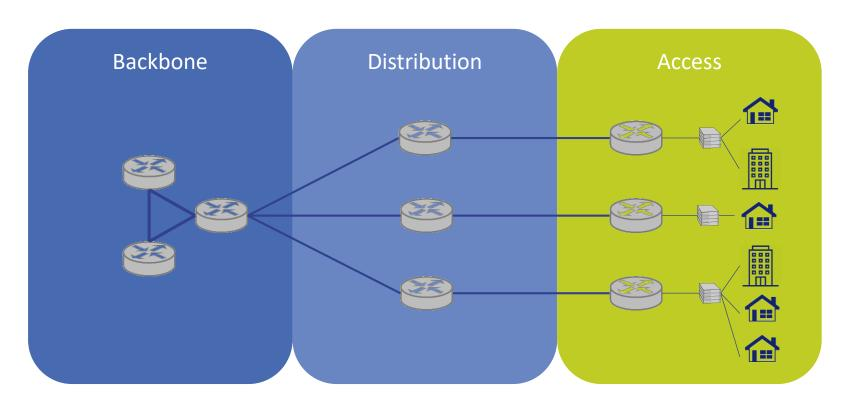


Broadband infrastructure information system





Broadband infrastructure information system

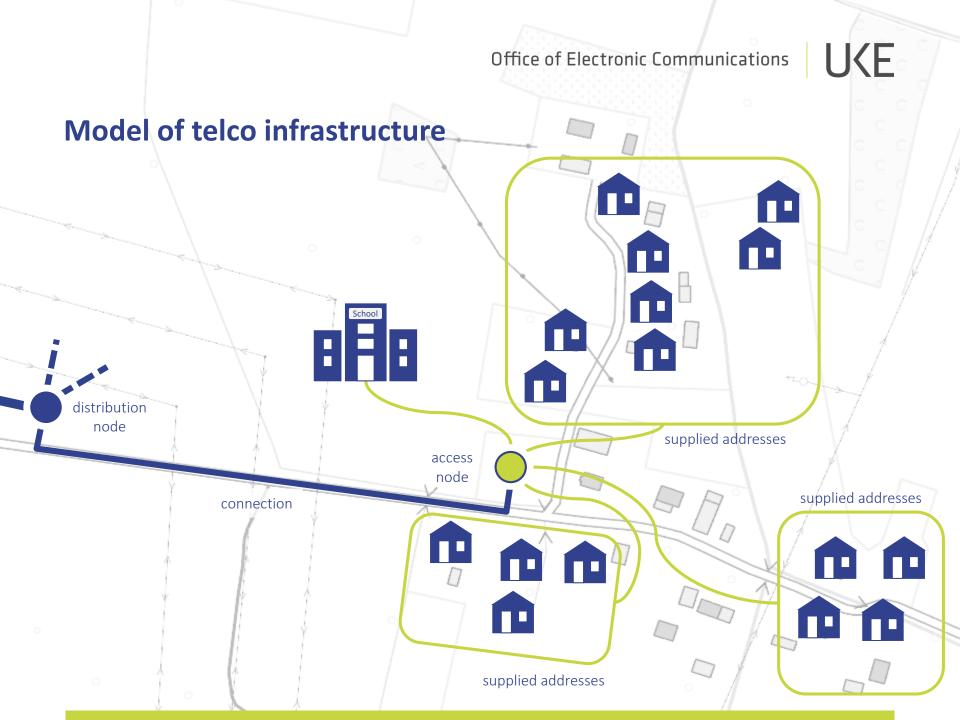


Nodes

Connections



Addresses supplied by access network





Databases used by UKE

Information System on Broadband Infrastructure **SIIS**

National Official Register of the Territorial Division **TERYT, NOBC**

Polish National Register of Boundaries **PRG**

Topographic Database **BDOT10K**

Universal Electronic System for Registration of the Population

PESEL

Demographics Database

UKE

Office of Electronic Communications

GUS

Central Statistical Office

GUGIK

General Office of Geodesy and Cartography

GUGIK

General Office of Geodesy and Cartography

MSWiA

Ministry of the Interior and Administration

Commercial supplier



Usage of data



Location data

Geographical coordinates:

51.958364 N 20.677742 E

Address data:

- voivodeship
- county
- municipality
- township
- street
- house no
- postal code

Data on infrastructure, services and demographic and economic situation of service recipients

Demographic and economic data:

- · average income
- education structure
- proffesional structure
- · age etc.

NOBC system:

- · number of premises in the building
- number of occupied premises
- number of unoccupied premises etc.

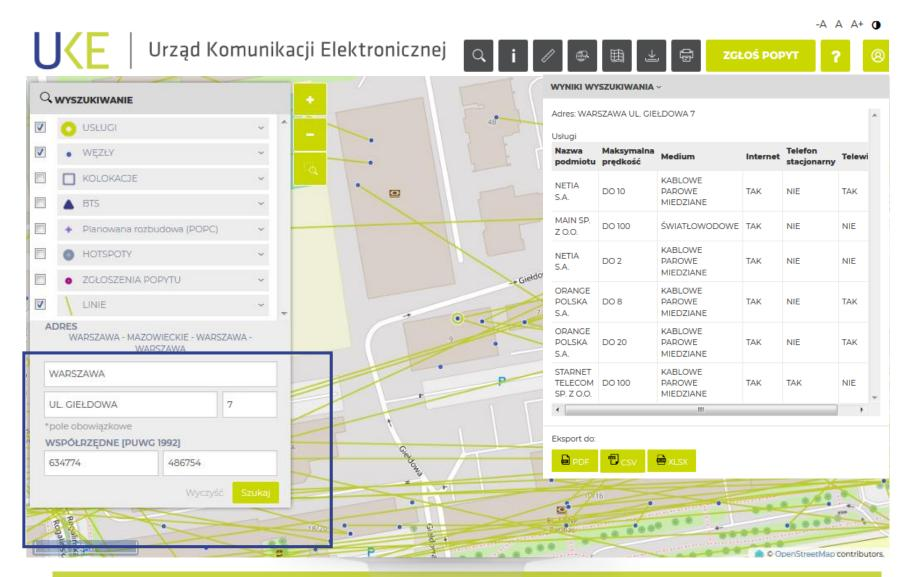
Broadband infrastructure information system:

- number and type of telco services
- technology
- medium (optic fiber, copper, radio),

• • •



Infrastructure and service searcher



www.uke.gov.pl