INTERNATIONAL TELECOMMUNICATION UNION



Radiocommunication Bureau (Direct Fax N°. +41 22 730 57 85)

Circular Letter CR/150 12 October 2000

To Administrations of Member States of ITU

Subject: Coordination contours of transmitting earth stations already recorded in the Master International Frequency Register (MIFR) in the bi-directionally allocated bands

References: - Document 1-6/97-E of 22 September 1999

- No. S9.17A of the Radio Regulations (1998 edition)
- Recommendation ITU-R IS.848-1, Volume 4 of the Radio Regulations (1998 edition)

To the Director-General

Dear Sir/Madam,

1 During its meeting of 10-18 May 1999 held in Paris, Task Group 1/6 discussed the examination of earth stations with respect to bi-directional coordination areas and a number of suggestions arose from those discussions. Since there is no method to determine the bi-directional coordination area for a receiving earth station, Task Group 1/6 requested the Radiocommunication Bureau, as a possible solution, to determine the transmitting earth station coordination areas for all specific transmitting earth stations recorded in MIFR in the bi-directionally allocated bands for future use in the examination of any new specific receiving earth station.

2 The Bureau studied the request of Task Group 1/6 and concurred with its proposal (Annex 1). To this effect, the Bureau agreed to establish the coordination contour for all specific transmitting earth stations already recorded in MIFR, in the frequency bands allocated to space radiocommunication services for bi-directional use, and make them available to administrations. This would enable administrations wishing to notify to the Bureau or bring into use any frequency assignment to any receiving earth station, to use the coordination area data of the earth station recorded in MIFR and any additional information relating to the coordination area received from other administrations with respect to their transmitting earth stations in order to verify whether the planned receiving earth station is located within the coordination area of any transmitting earth station of another administration and thereafter proceed with the application of Nos. S9.29 and S9.31 coordination procedure as required.

3 This process has now been endorsed by WRC-2000 and § 1.4.4 of the new Appendix S7 approved by it provides that "In this case, where two earth stations are operating in opposite directions of transmission it is only necessary to establish the coordination area for the transmitting earth station, as receiving earth stations will automatically be taken into consideration. Hence, a receiving earth station operating in a bi-directionally allocated frequency band will only be involved in coordination with a transmitting earth station if it is located within the transmitting earth station's coordination area."

4 The methodology for calculating the coordination area of the transmitting earth station operating in the bi-directionally allocated bands provided in Recommendation ITU-R IS.848-1 in Volume 4 of the Radio Regulations (1998 edition) is used for calculating the coordination area of the attached transmitting earth stations (Annex 2), since all these transmitting earth stations were recorded in MIFR when the Radio Regulations (1998 edition) entered into force on 1 January 1999.

4.1 Before an administration brings into use or notifies to the Bureau any frequency assignments to a transmitting or receiving earth station it shall follow the procedure explained below.

4.1.1 <u>In the case of transmitting earth stations</u>: The administration should use the provisions of Appendix S5 and the methodology of Recommendation ITU-R IS.848-1 in Volume 4 of the Radio Regulations in order to calculate the coordination area and effect coordination of the assignments with each administration whose territory lies wholly or partly within that coordination area. The procedure given in the new Appendix S7 adopted by WRC-2000 will have to be used from the date when it becomes effective.

4.1.2 <u>In the case of receiving earth stations</u>: The administration should use the coordination area data of the existing earth stations recorded in MIFR and enclosed with this Circular Letter and any additional coordination area data received from other administrations for planned transmitting earth stations (described in § 2 above) to verify whether the receiving earth station falls within the coordination area of any transmitting earth station of another administration and thereafter proceed with the Nos. S9.29/S9.31 coordination process as required.

5 Examination by the Bureau: After completion of the coordination process specified above, when an administration notifies to the Bureau a frequency assignment to a transmitting or receiving earth station, the Bureau examines, among other things, its conformity with the procedures relating to coordination with other administrations in accordance with the provisions of No. S11.32. For a transmitting earth station, the Bureau calculates the coordination area and checks whether or not the notifying administration successfully completed coordination with those administrations whose territory lies wholly or partially within the coordination area of the planned earth station. For a receiving earth station, the Bureau checks whether the earth station is located within the coordination area of any of the existing transmitting earth stations, and if so, whether or not the notifying administration successfully completed coordination with that administration. Further, in accordance with the Rules of Procedure (§ 5 relating to No. S11.32) "If, within a period of three years following the date of notification of the earth station operating in the opposite direction of transmission, the Bureau receives a comment from another administration, indicating that the concerned assignment was included in a coordination procedure initiated by this later administration pursuant to No. S9.29 in respect to its earth station(s) coordination under No. S9.17A, and was not agreed to, or was agreed with different technical characteristics, the Bureau will review the situation in accordance with the relevant provisions of Article S14 and will proceed accordingly."

- 3 -CR/150–Е

6 Since the procedure of using the coordination contours of transmitting earth stations has now been endorsed by WRC-2000, the Bureau has prepared the coordination contours of specific transmitting earth stations already recorded in MIFR operating in the frequency bands allocated with equal rights to space radiocommunication services in both directions of transmission. The administrations could use these contours as explained in § 4.1 above for verifying the coordination requirements of their planned receiving earth stations.

Yours faithfully,

Robert W. Jones Director, Radiocommunication Bureau

Annexes : 2

Distribution:

- Administrations of Member States of the ITU
- Members of the Radio Regulations Board





INTERNATIONAL TELECOMMUNICATION UNION

RADIOCOMMUNICATION STUDY GROUPS Document 1-6/97-E 22 September 1999 Original: English only

Annex 1

Received: 22 September 1999

Director, Radiocommunication Bureau

EXAMINATION OF EARTH STATIONS WITH RESPECT TO BIDIRECTIONAL COORDINATION AREAS

1 The Radiocommunication Bureau examined the Note to the Director, BR from Task Group 1/6 (Reference Document 1-6/TEMP/45-Edited dated 20 May 1999, Paris, 10-18 May 1999) regarding the examination of earth stations with respect to bidirectional coordination areas and requesting the BR to study this matter further in order to identify possible solutions to the problem.

- 2 TG 1/6 concluded that the BR could help by examining, in bi-directionally allocated bands:
- any new specific transmitting earth station with respect to the requirement to coordinate with any administration the territory of which falls inside the bidirectional coordination area;
- any new specific receiving earth station with respect to already notified transmitting earth stations to determine whether it falls inside the bidirectional coordination area of such a transmitting earth station; and
- all specific transmitting earth stations recorded in the MIFR when a future WRC changes a previous earth-to-space allocation of a frequency band into a bidirectional allocation by determining the bidirectional coordination areas for future use in the examination of any new specific receiving earth station.

3 The Bureau concurs with the solution suggested by TG 1/6. To this effect, the Bureau will establish the coordination contours for all notified specific transmitting earth stations in the frequency bands allocated to space radiocommunication services for bidirectional use and make them available to administrations through the SRS on CD-ROM. Then the coordination process envisaged in Nos.**S9.29** and **S9.31** for planned transmitting or receiving earth stations in bi-directionally allocated band will be possible as explained below.

3.1 Before an administration notifies to the Bureau or brings into use any frequency assignment to a transmitting earth station, the administration should use the provisions of APS5 for calculation of the coordination area and effect coordination of the assignment with each administration whose territory lies wholly or partly within the coordination area of the planned earth station.

- 5 -CR/150–FES REC 848

3.2 Before an administration notifies to the Bureau or brings into use any frequency assignment to a receiving earth station, the administration should use the coordination area data of the existing earth stations recorded in MIFR and provided by the Bureau on CD-ROM and any additional information relating to coordination area received from other administrations with respect to the transmitting earth stations (described in § 3.1 above) to verify whether the receiving earth station located within the coordination area of any transmitting earth station of another administration and thereafter proceed with the application of Nos.**S9.29** and **S9.31** coordination procedure as required. This situation is similar to the coordination of terrestrial stations with earth stations and vice versa, as specified in Nos.**S9.18**.

3.3 In accordance with paragraph 5 of Rules of Procedure relating to S11.32, the Bureau when applying the procedure of Article S11, in its examinations of a frequency assignment notice to an earth station operating in the opposite direction of transmission, from the point of view of its conformity with the procedures relating to coordination with respect to earth stations of other administrations, it takes into account those earth stations which are recorded in the Master Register. Any other information if communicated to the Bureau relating to the result of coordination of a transmitting or receiving earth station operating in the opposite direction of transmission when successfully completed, would also be reflected in the appropriate column in the Master Register. If, within a period of three years following the date of notification of the earth station operating in the opposite direction of transmission, the Bureau receives a comment from another administration, indicating that the concerned assignment was included in a coordination procedure initiated by this later administration pursuant to No.S9.29 in respect to its earth station(s) coordination under No.**S9.17A**, and was not agreed to, or was agreed with different technical characteristics, the Bureau will review the situation in accordance with the relevant provisions of Article S14 and will proceed accordingly.

4 If this coordination procedure is adopted, the Bureau is of the opinion that it is not necessary to establish a methodology to determine the bidirectional coordination contour for receiving earth stations. Taking into account the above information Task Group 1/6 may wish to propose this solution in the TG1/6 contribution to the CPM in order to clarify the coordination procedure for earth stations in bi-directionally allocated bands.

- 6 -CR/150–FES

Annexe/ Annex/ Anexo 2

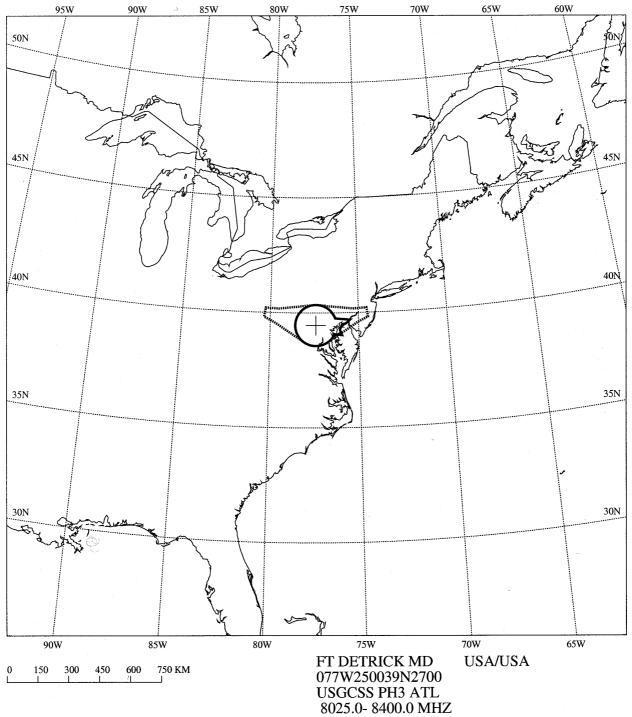
BR Space Radiocommunication Stations Query List

List of Earth Stations Operating in Frequency Slot(s)

			т.	1070 1250 154 154 1770 1930 269 4000 519 670 802	00.000000 00.000000 75.000000 00.000000 00.000000 55.000000 55.000000 50.000000 50.000000 50.000000 25.000000	to 12750. to 15650. to 1710. to 18400. to 19600. to 2690. to 40500. to 5216. to 7075. to 8400.	000000 MH2 000000 MH2 000000 MH2 000000 MH2 000000 MH2 000000 MH2 000000 MH2 000000 MH2 000000 MH2	2 2 2 2 2 2 2 2 2 2 2 2 2 2 2 2		
+/-	Ntwk ID	Cty	Station Name	T	Longitude	Latitude	Satellite	e Name	OrbLong	R St
			FT DETRICK MD FT MCPHERSON GA MANCHESTER NH NORTHWEST VA MANCHESTER NH	ស ស ស ស	-77.4170 -84.4170 -71.6330 -76.3000 -71.6300	39.4500 33.7000 42.9300 36.9500 42.9200				
			KESTER	S	4.1000	50.7700		HASE-3		
	90502467 90502468	CAN CAN	CARP ONT FOLLY LAKE NS	ន ន	-76.0570 -63.5430	45.3500 45.5800	SATCOM PH SATCOM PH	IASE-3 IASE-3	-18.00	N 50 N 50
	90502469 90502470		BAD BERGZABERN EUSKIRCHEN	ន្ធន	7.9830 6.7500	49.1200 50.6700	SATCOM PH SATCOM PH	IASE-3 IASE-3	-18.00 -18.00	N 50 N 50
	90502473	DNK	LUNDBAKKE	S	9.1500	56.2300	SATCOM PH	IASE-3	-18.00	N 50
	90502475 90502477 90502479 90502481	G GIB G G	BALADO BRIDGE GIBRALTAR OAKHANGER SHETLAND	ន ន ន	-3.4670 -5.3500 -0.9000 -0.8420	56.2200 36.1200 51.1200 60.8300	SATCOM PH SATCOM PH SATCOM PH SATCOM PH	IASE-3 IASE-3 IASE-3 IASE-3	-18.00 -18.00 -18.00 -18.00	N 50 N 50 N 50 N 50
	90502483	GRC	ΔΨΔΙ.ΔΝΨΤ	S	23 0170		SATCOM PH	IASE-3	-18.00	N 50
	90502485 90502487 90502489	I I I	CIVITAVECCHIA PAPORTELLO VERONA	ន ទ	11.7330 14.8170 11.0000	42.1700 37.5800 45.5800	SATCOM PH SATCOM PH SATCOM PH	IASE-3 IASE-3 IASE-3	-18.00 -18.00 -18.00	N 50 N 50 N 50
	90502490 90502491	ISL ISL	KEFLAVIK KEFLAVIK 1				SATCOM PH SATCOM PH	IASE-3 IASE-3	-18.00 -18.00	N 50 N 50
	90502495	POR	LISBOA	S	-9.1670	38.5500		IASE-3		
	90502497 90502498 90502500	TUR TUR TUR	ANKARA ANKARA 1 IZMIR	S S	32.7170 32.7000 27.2330	39.9000 39.9000 38.2500	SATCOM PH SATCOM PH SATCOM PH	IASE-3 IASE-3 IASE-3	-18.00 -18.00 -18.00	N 50 N 50 N 50
	90502501 90503464 90503466 90503471	USA USA USA USA	NORFOLK VA FT DETRICK MD MANCHESTER NH NORTHWEST VA	S	-76.3170 -77.4170 -71.6330 -76.3000	36.9500 39.4500 42.9300 36.9500	SATCOM PH USGCSS PH USGCSS PH USGCSS PH USGCSS PH	I3 ATL I3 ATL	-18.00 -12.00 -12.00 -12.00 -52.50	N 50 N 50 N 50
А	90910001	FRO	FAROES	S	-6.9650	62.0700	SATCOM PH	IASE-3	-18.00	N 50
A	91910060	D	AUGSBURG	S	10.8670	48.4500	USGCSS PH	13 W ATL	-52.50	N 50
A	95500276	TUR	PIRINCLIK	S	39.9940	37.9000	USGCSS PH	13 INDOC	60.00	N 50
A	95500281	RUS	KHABAROVSK	S	135.1670	48.5500	GOMS-M		76.00	N 50
A	96500571	AZR	LAJES	S	-27.0960	38.7600	USGCSS PH	I3B ATL	-12.00	N 50
A	97500364	HOL	SCHOONHOVEN	S	4.8500	51.9500	SATCOM-4		-17.80	N 50

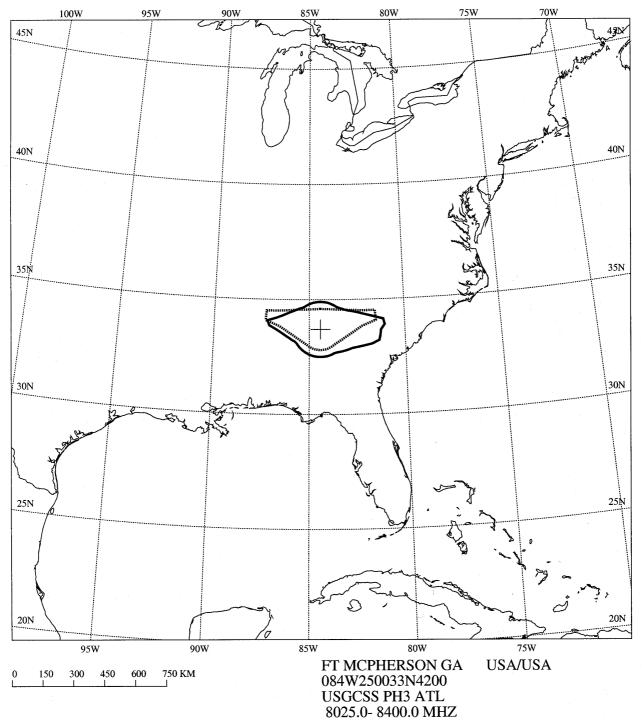
- 7 -CR/150–FES REC 848

CONTOURS DE COORDINATION DE LA STATION TERRIENNE DE TRANSMISSION TRANSMITTING EARTH STATION COORDINATION CONTOURS CONTORNOS DE COORDINACION DE LA ESTACION TERRENA TRANSMISORA



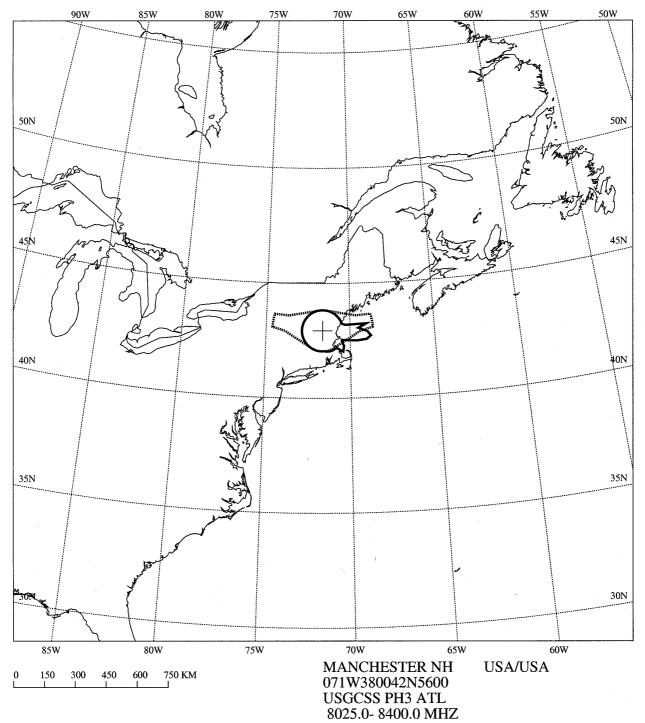
- 8 -CR/150–FES REC 848

CONTOURS DE COORDINATION DE LA STATION TERRIENNE DE TRANSMISSION TRANSMITTING EARTH STATION COORDINATION CONTOURS CONTORNOS DE COORDINACION DE LA ESTACION TERRENA TRANSMISORA



- 9 -CR/150–FES REC 848

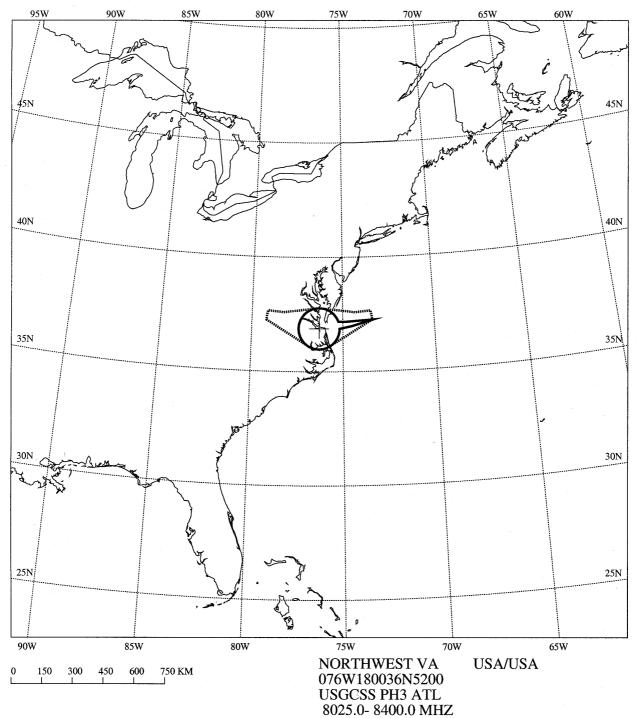
CONTOURS DE COORDINATION DE LA STATION TERRIENNE DE TRANSMISSION TRANSMITTING EARTH STATION COORDINATION CONTOURS CONTORNOS DE COORDINACION DE LA ESTACION TERRENA TRANSMISORA



510063441

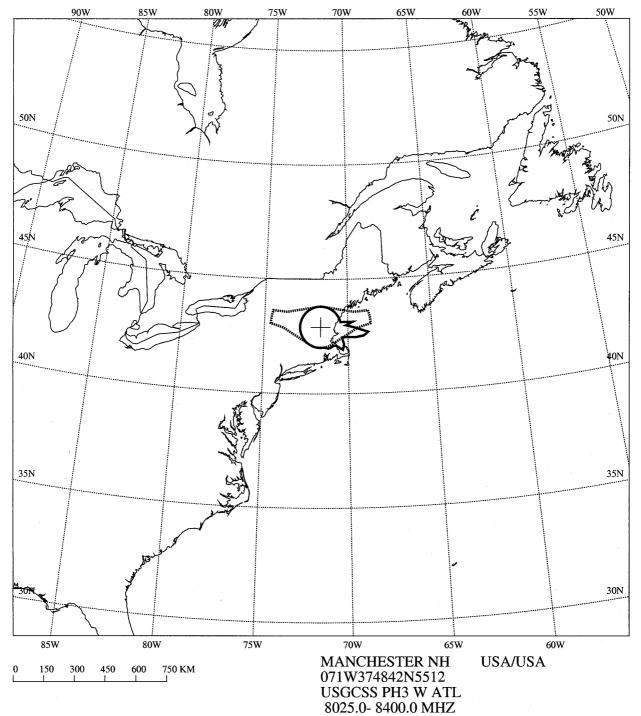
- 10 -CR/150–FES REC 848

CONTOURS DE COORDINATION DE LA STATION TERRIENNE DE TRANSMISSION TRANSMITTING EARTH STATION COORDINATION CONTOURS CONTORNOS DE COORDINACION DE LA ESTACION TERRENA TRANSMISORA



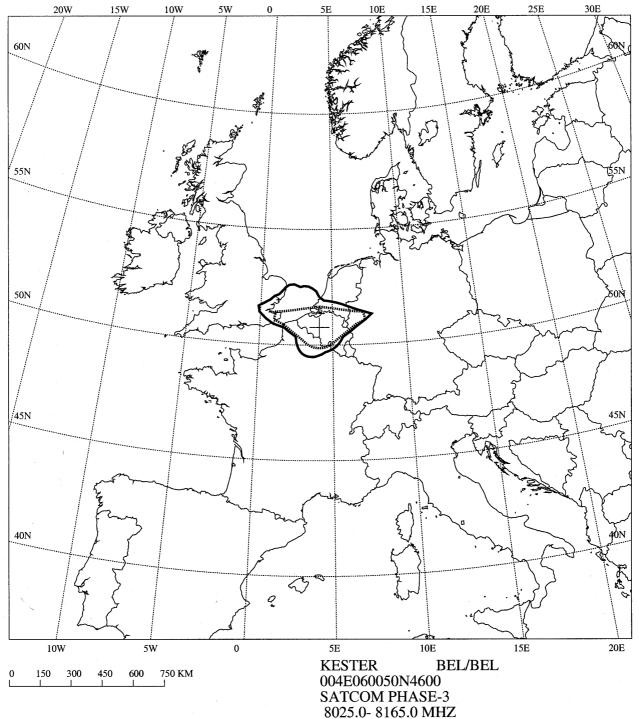
- 11 -CR/150–FES REC 848

CONTOURS DE COORDINATION DE LA STATION TERRIENNE DE TRANSMISSION TRANSMITTING EARTH STATION COORDINATION CONTOURS CONTORNOS DE COORDINACION DE LA ESTACION TERRENA TRANSMISORA



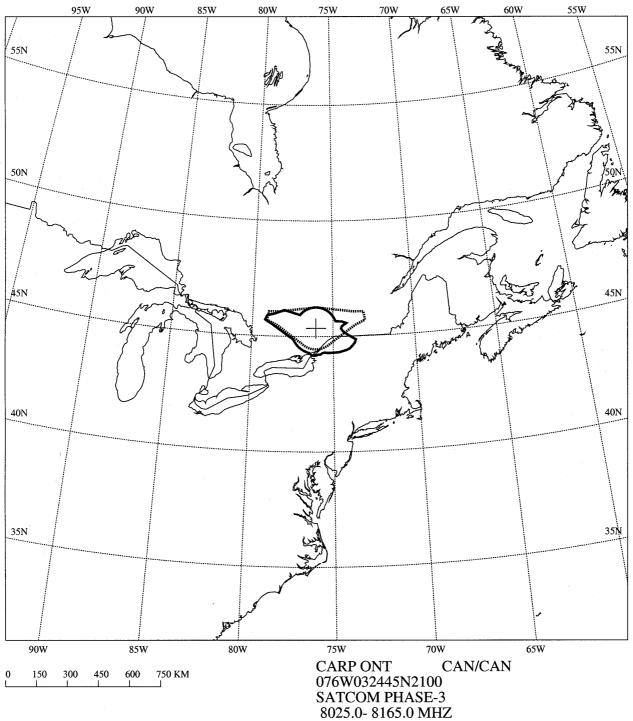
- 12 -CR/150–FES REC 848

CONTOURS DE COORDINATION DE LA STATION TERRIENNE DE TRANSMISSION TRANSMITTING EARTH STATION COORDINATION CONTOURS CONTORNOS DE COORDINACION DE LA ESTACION TERRENA TRANSMISORA



- 13 -CR/150–FES REC 848

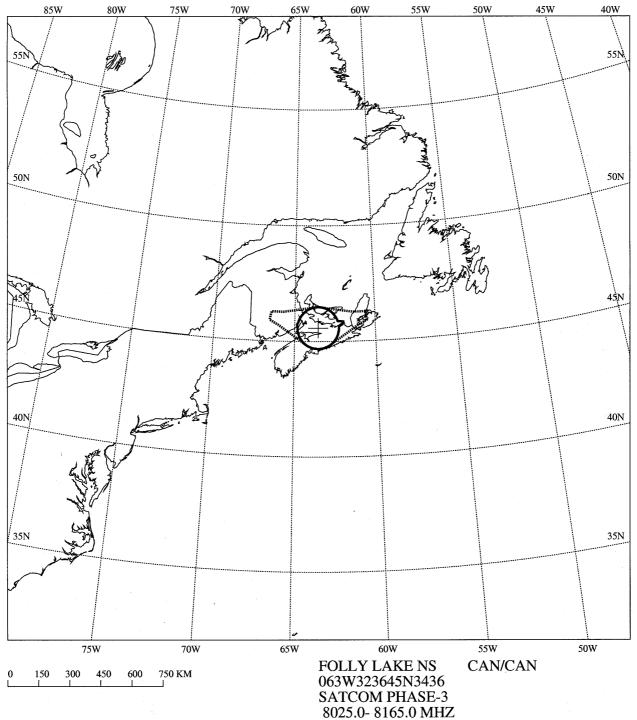
CONTOURS DE COORDINATION DE LA STATION TERRIENNE DE TRANSMISSION TRANSMITTING EARTH STATION COORDINATION CONTOURS CONTORNOS DE COORDINACION DE LA ESTACION TERRENA TRANSMISORA



510064001

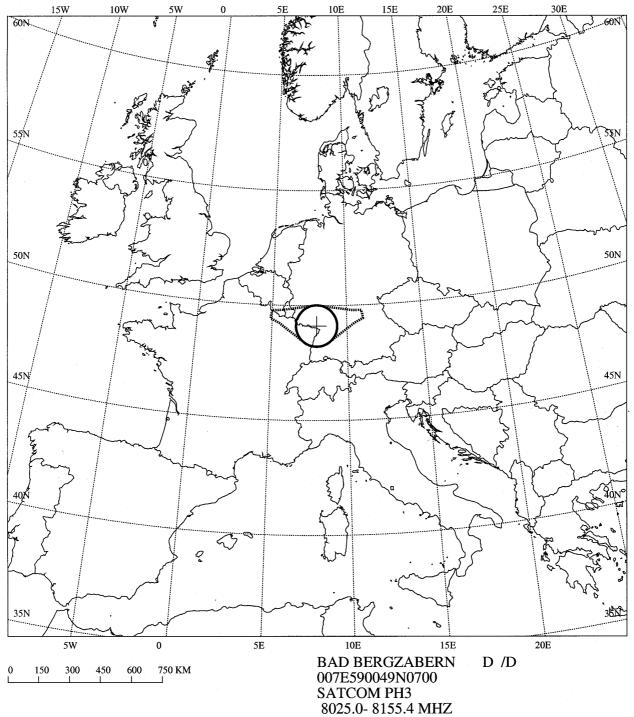
- 14 -CR/150–FES REC 848

CONTOURS DE COORDINATION DE LA STATION TERRIENNE DE TRANSMISSION TRANSMITTING EARTH STATION COORDINATION CONTOURS CONTORNOS DE COORDINACION DE LA ESTACION TERRENA TRANSMISORA



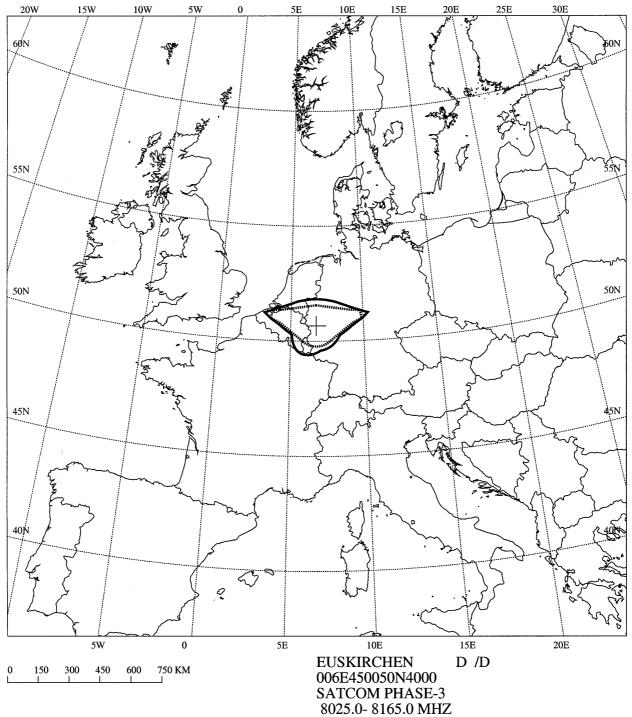
- 15 -CR/150–FES REC 848

CONTOURS DE COORDINATION DE LA STATION TERRIENNE DE TRANSMISSION TRANSMITTING EARTH STATION COORDINATION CONTOURS CONTORNOS DE COORDINACION DE LA ESTACION TERRENA TRANSMISORA



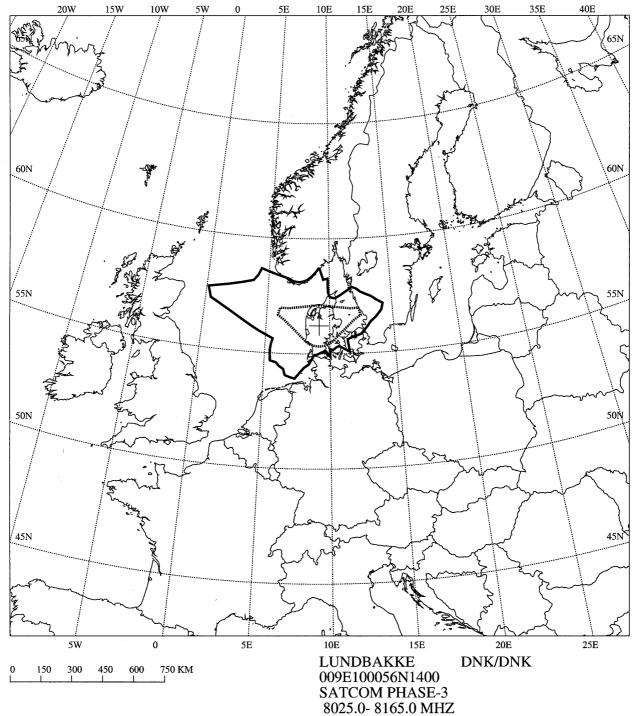
- 16 -CR/150–FES REC 848

CONTOURS DE COORDINATION DE LA STATION TERRIENNE DE TRANSMISSION TRANSMITTING EARTH STATION COORDINATION CONTOURS CONTORNOS DE COORDINACION DE LA ESTACION TERRENA TRANSMISORA



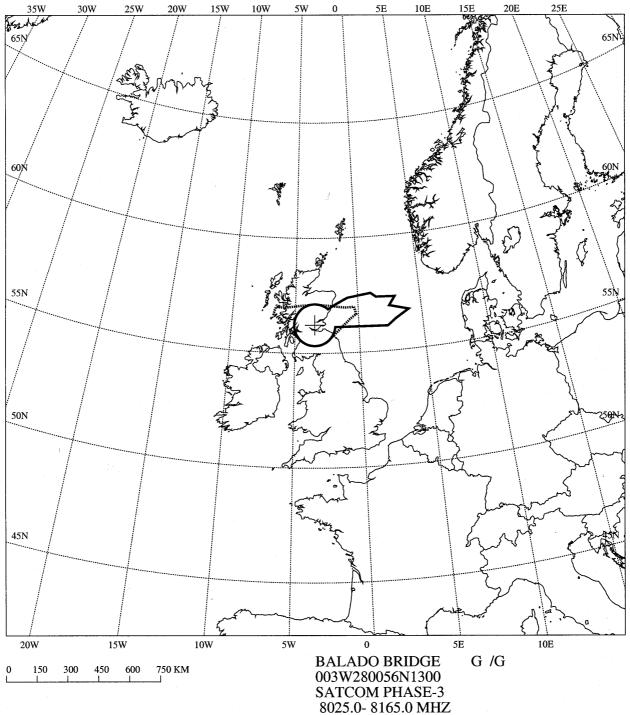
- 17 -CR/150–FES REC 848

CONTOURS DE COORDINATION DE LA STATION TERRIENNE DE TRANSMISSION TRANSMITTING EARTH STATION COORDINATION CONTOURS CONTORNOS DE COORDINACION DE LA ESTACION TERRENA TRANSMISORA



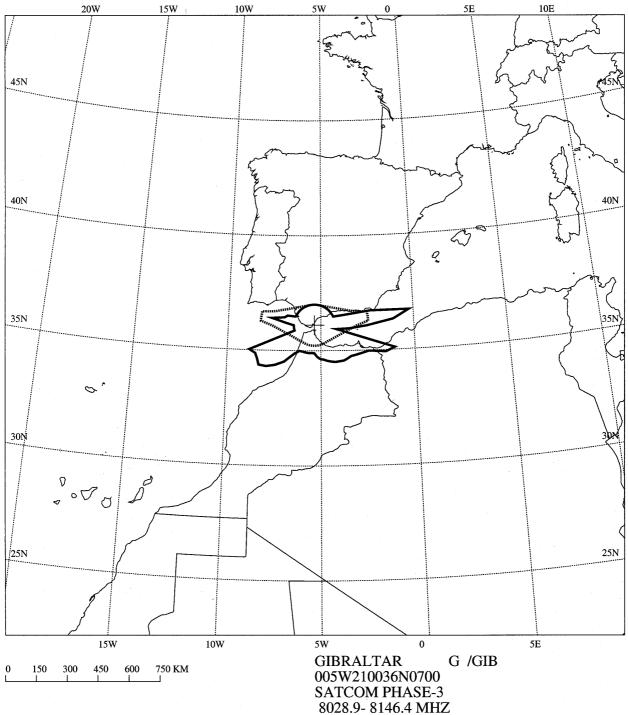
- 18 -CR/150–FES REC 848

CONTOURS DE COORDINATION DE LA STATION TERRIENNE DE TRANSMISSION TRANSMITTING EARTH STATION COORDINATION CONTOURS CONTORNOS DE COORDINACION DE LA ESTACION TERRENA TRANSMISORA



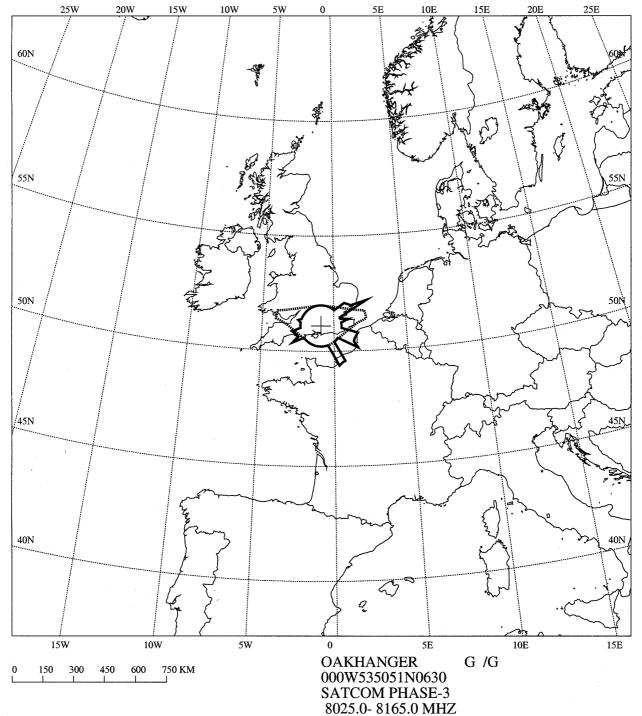
- 19 -CR/150–FES REC 848

CONTOURS DE COORDINATION DE LA STATION TERRIENNE DE TRANSMISSION TRANSMITTING EARTH STATION COORDINATION CONTOURS CONTORNOS DE COORDINACION DE LA ESTACION TERRENA TRANSMISORA



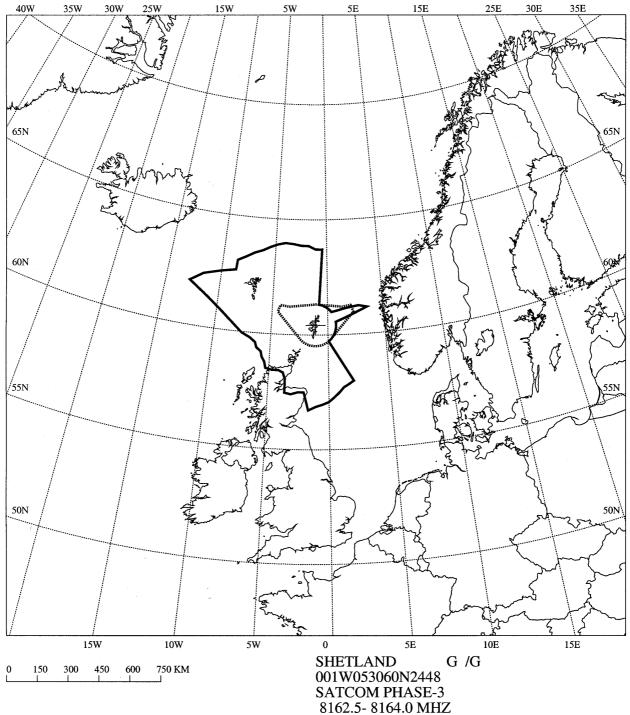
- 20 -CR/150–FES REC 848

CONTOURS DE COORDINATION DE LA STATION TERRIENNE DE TRANSMISSION TRANSMITTING EARTH STATION COORDINATION CONTOURS CONTORNOS DE COORDINACION DE LA ESTACION TERRENA TRANSMISORA



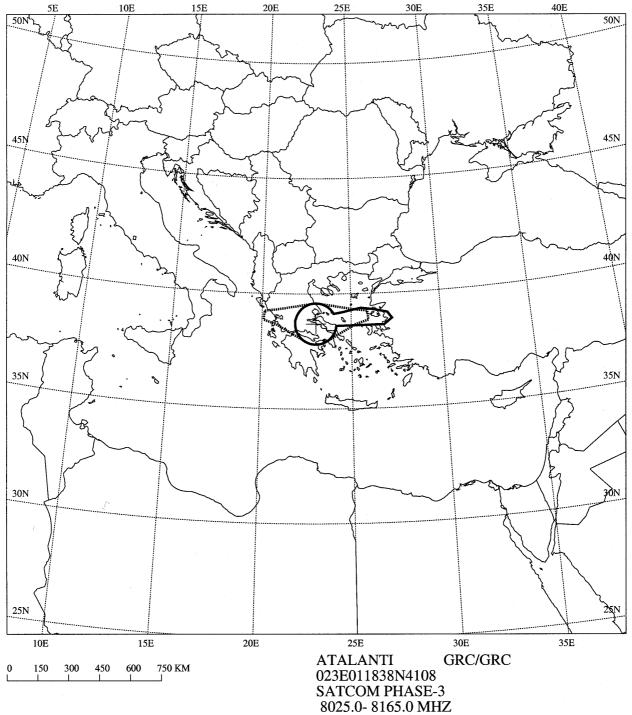
- 21 -CR/150–FES REC 848

CONTOURS DE COORDINATION DE LA STATION TERRIENNE DE TRANSMISSION TRANSMITTING EARTH STATION COORDINATION CONTOURS CONTORNOS DE COORDINACION DE LA ESTACION TERRENA TRANSMISORA



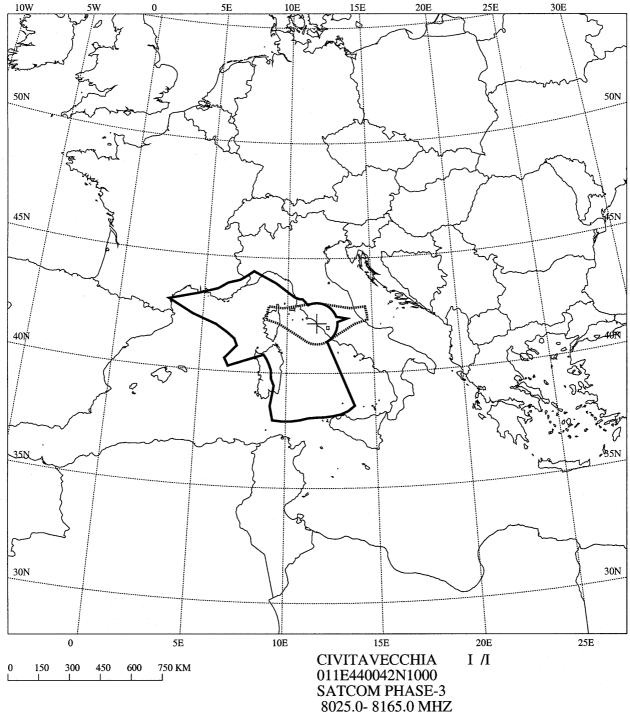
- 22 -CR/150–FES REC 848

CONTOURS DE COORDINATION DE LA STATION TERRIENNE DE TRANSMISSION TRANSMITTING EARTH STATION COORDINATION CONTOURS CONTORNOS DE COORDINACION DE LA ESTACION TERRENA TRANSMISORA



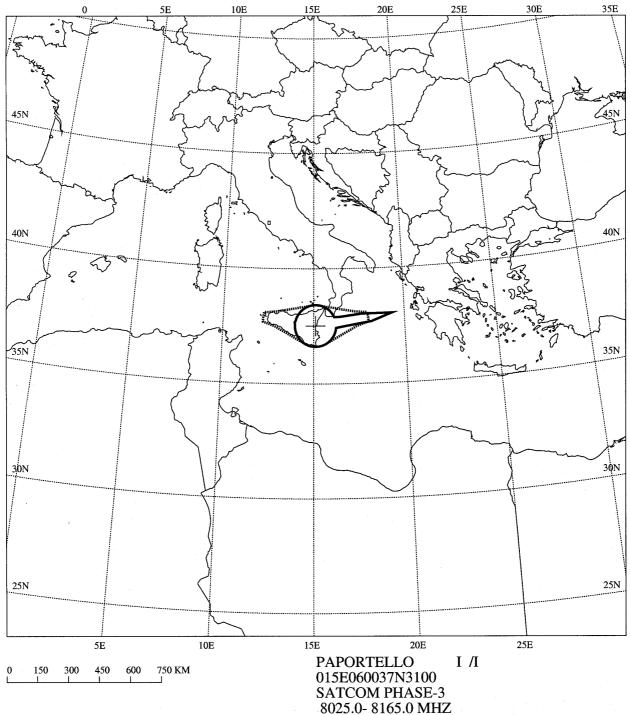
- 23 -CR/150–FES REC 848

CONTOURS DE COORDINATION DE LA STATION TERRIENNE DE TRANSMISSION TRANSMITTING EARTH STATION COORDINATION CONTOURS CONTORNOS DE COORDINACION DE LA ESTACION TERRENA TRANSMISORA



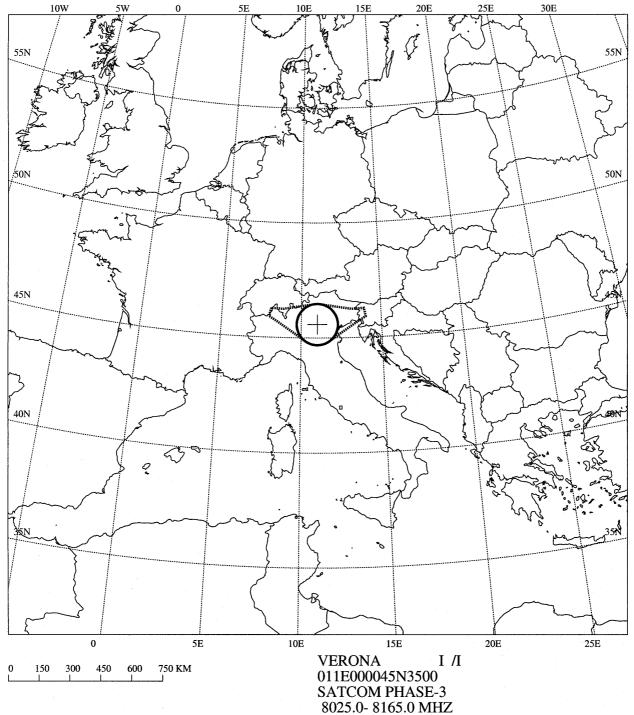
- 24 -CR/150–FES REC 848

CONTOURS DE COORDINATION DE LA STATION TERRIENNE DE TRANSMISSION TRANSMITTING EARTH STATION COORDINATION CONTOURS CONTORNOS DE COORDINACION DE LA ESTACION TERRENA TRANSMISORA



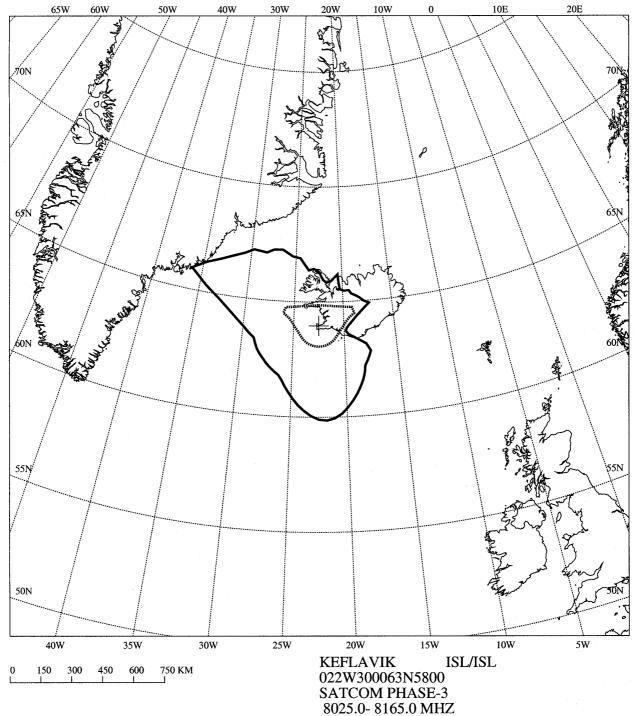
- 25 -CR/150–FES REC 848

CONTOURS DE COORDINATION DE LA STATION TERRIENNE DE TRANSMISSION TRANSMITTING EARTH STATION COORDINATION CONTOURS CONTORNOS DE COORDINACION DE LA ESTACION TERRENA TRANSMISORA



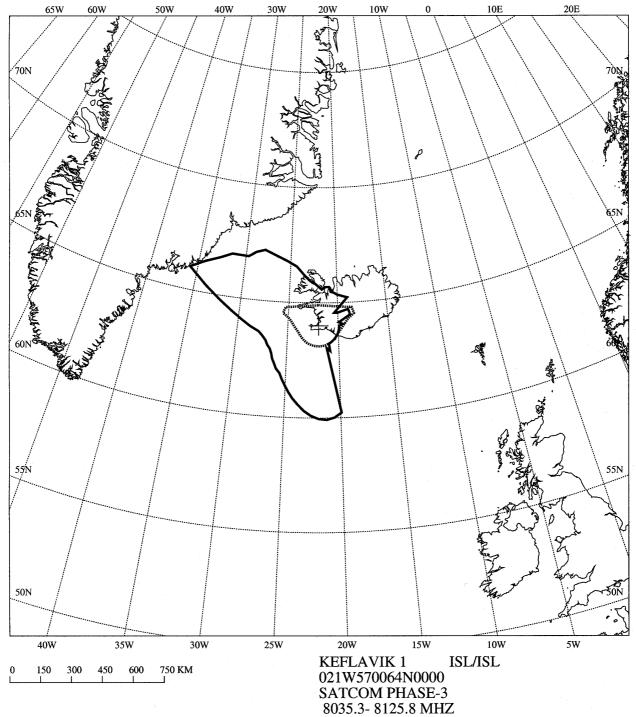
- 26 -CR/150–FES REC 848

CONTOURS DE COORDINATION DE LA STATION TERRIENNE DE TRANSMISSION TRANSMITTING EARTH STATION COORDINATION CONTOURS CONTORNOS DE COORDINACION DE LA ESTACION TERRENA TRANSMISORA



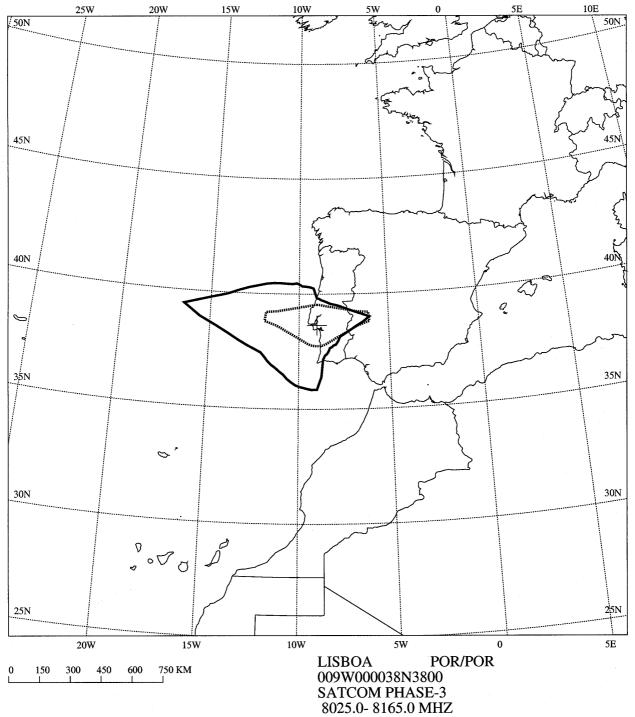
- 27 -CR/150–FES REC 848

CONTOURS DE COORDINATION DE LA STATION TERRIENNE DE TRANSMISSION TRANSMITTING EARTH STATION COORDINATION CONTOURS CONTORNOS DE COORDINACION DE LA ESTACION TERRENA TRANSMISORA



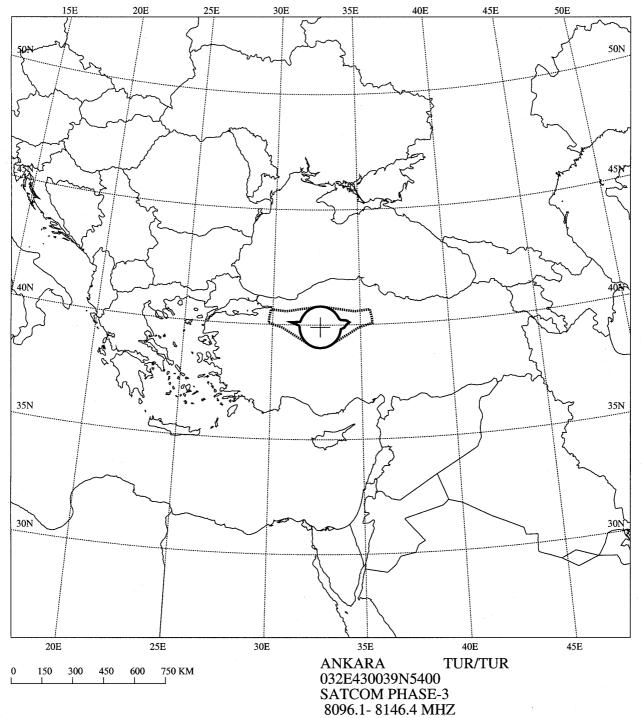
- 28 -CR/150–FES REC 848

CONTOURS DE COORDINATION DE LA STATION TERRIENNE DE TRANSMISSION TRANSMITTING EARTH STATION COORDINATION CONTOURS CONTORNOS DE COORDINACION DE LA ESTACION TERRENA TRANSMISORA



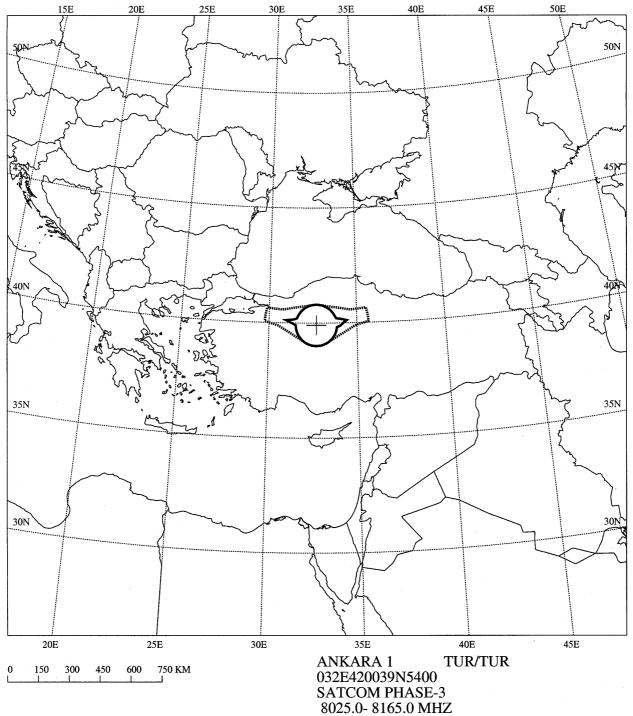
- 29 -CR/150–FES REC 848

CONTOURS DE COORDINATION DE LA STATION TERRIENNE DE TRANSMISSION TRANSMITTING EARTH STATION COORDINATION CONTOURS CONTORNOS DE COORDINACION DE LA ESTACION TERRENA TRANSMISORA



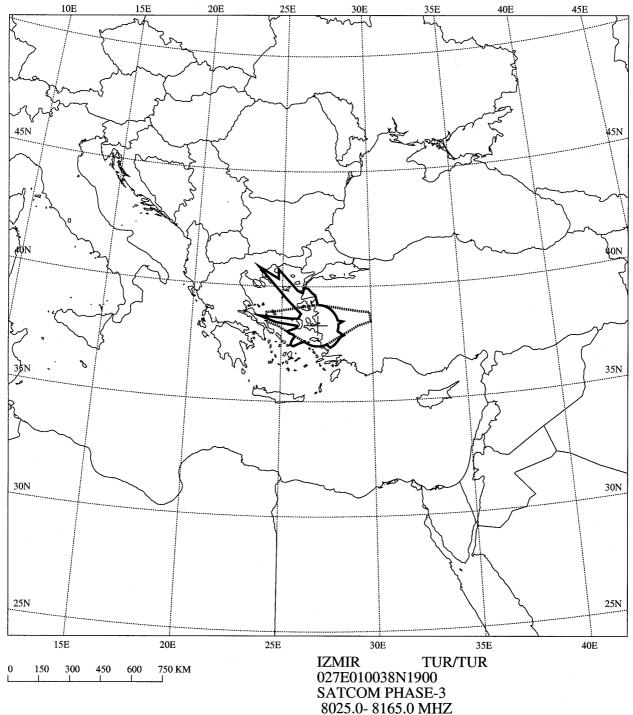
- 30 -CR/150–FES REC 848

CONTOURS DE COORDINATION DE LA STATION TERRIENNE DE TRANSMISSION TRANSMITTING EARTH STATION COORDINATION CONTOURS CONTORNOS DE COORDINACION DE LA ESTACION TERRENA TRANSMISORA



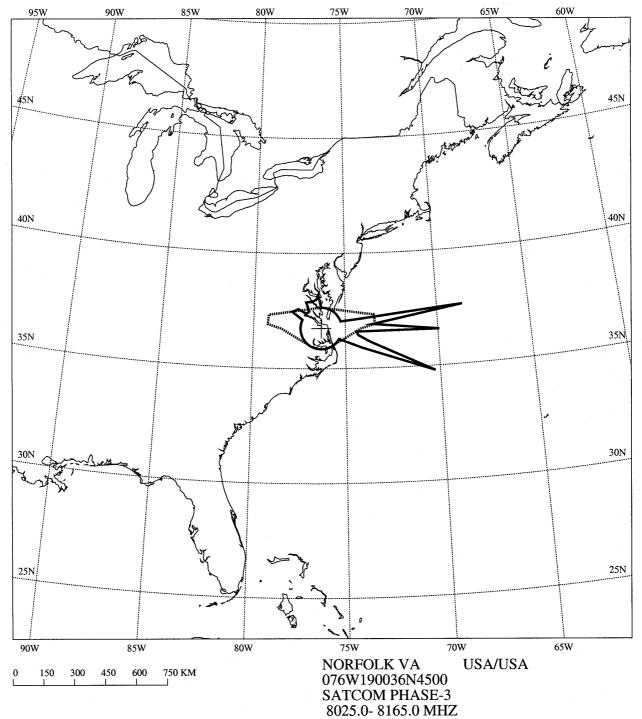
- 31 -CR/150–FES REC 848

CONTOURS DE COORDINATION DE LA STATION TERRIENNE DE TRANSMISSION TRANSMITTING EARTH STATION COORDINATION CONTOURS CONTORNOS DE COORDINACION DE LA ESTACION TERRENA TRANSMISORA



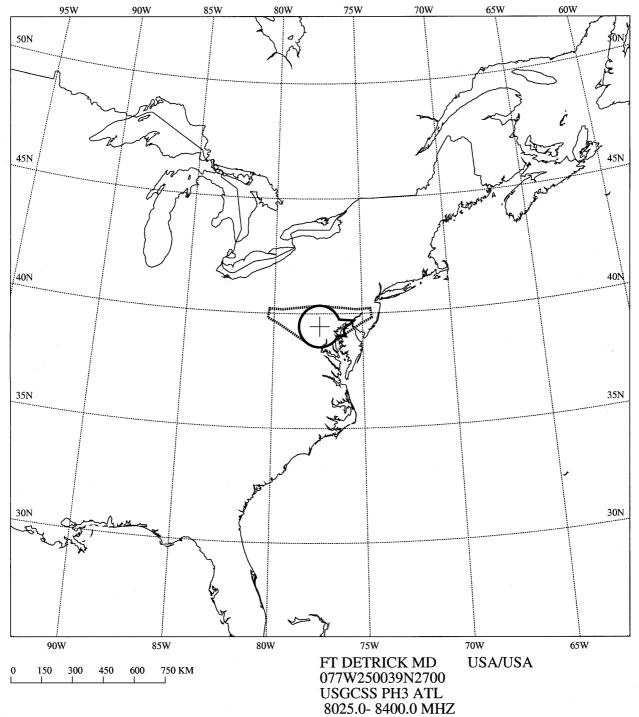
- 32 -CR/150–FES REC 848

CONTOURS DE COORDINATION DE LA STATION TERRIENNE DE TRANSMISSION TRANSMITTING EARTH STATION COORDINATION CONTOURS CONTORNOS DE COORDINACION DE LA ESTACION TERRENA TRANSMISORA



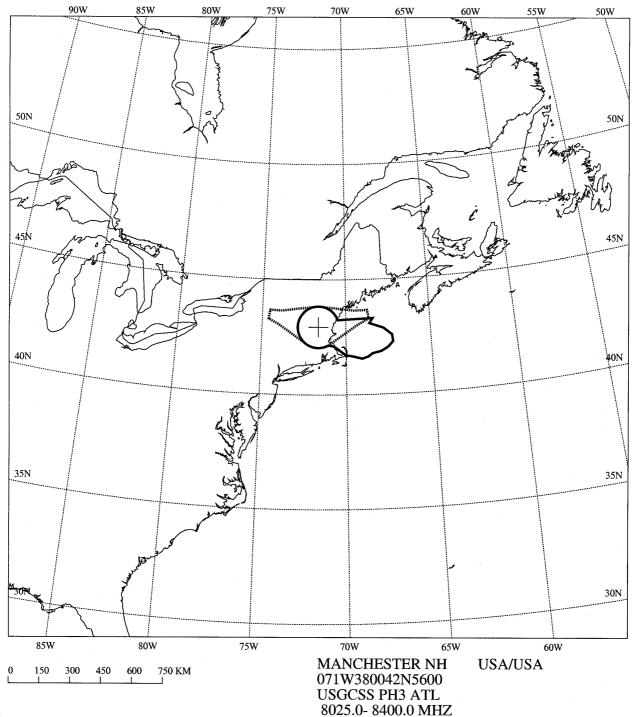
- 33 -CR/150–FES REC 848

CONTOURS DE COORDINATION DE LA STATION TERRIENNE DE TRANSMISSION TRANSMITTING EARTH STATION COORDINATION CONTOURS CONTORNOS DE COORDINACION DE LA ESTACION TERRENA TRANSMISORA



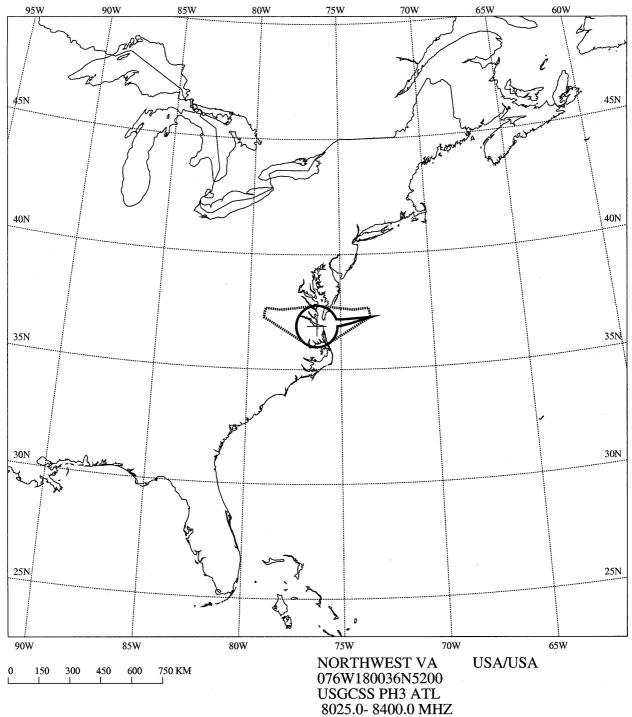
- 34 -CR/150–FES REC 848

CONTOURS DE COORDINATION DE LA STATION TERRIENNE DE TRANSMISSION TRANSMITTING EARTH STATION COORDINATION CONTOURS CONTORNOS DE COORDINACION DE LA ESTACION TERRENA TRANSMISORA



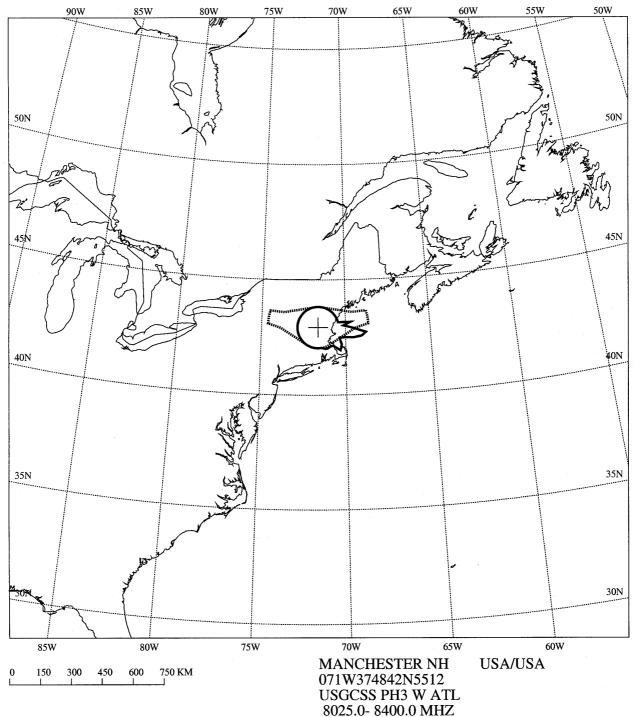
- 35 -CR/150–FES REC 848

CONTOURS DE COORDINATION DE LA STATION TERRIENNE DE TRANSMISSION TRANSMITTING EARTH STATION COORDINATION CONTOURS CONTORNOS DE COORDINACION DE LA ESTACION TERRENA TRANSMISORA



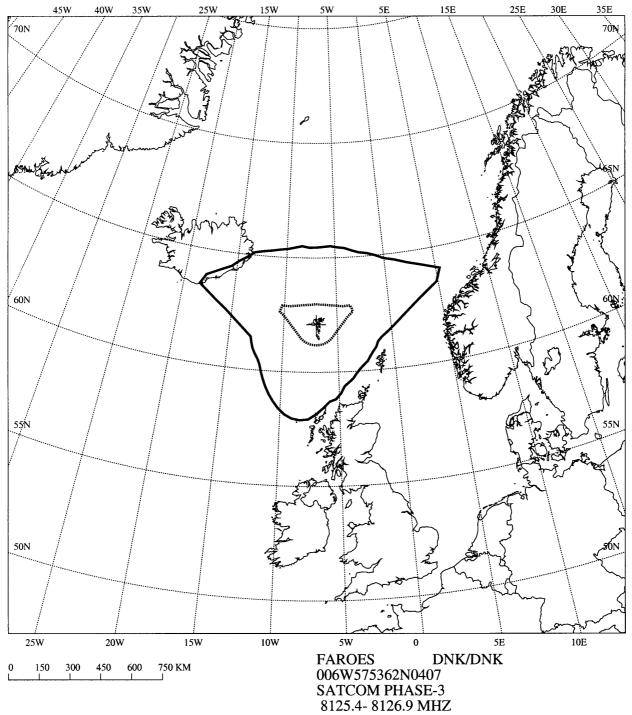
- 36 -CR/150–FES REC 848

CONTOURS DE COORDINATION DE LA STATION TERRIENNE DE TRANSMISSION TRANSMITTING EARTH STATION COORDINATION CONTOURS CONTORNOS DE COORDINACION DE LA ESTACION TERRENA TRANSMISORA



- 37 -CR/150–FES REC 848

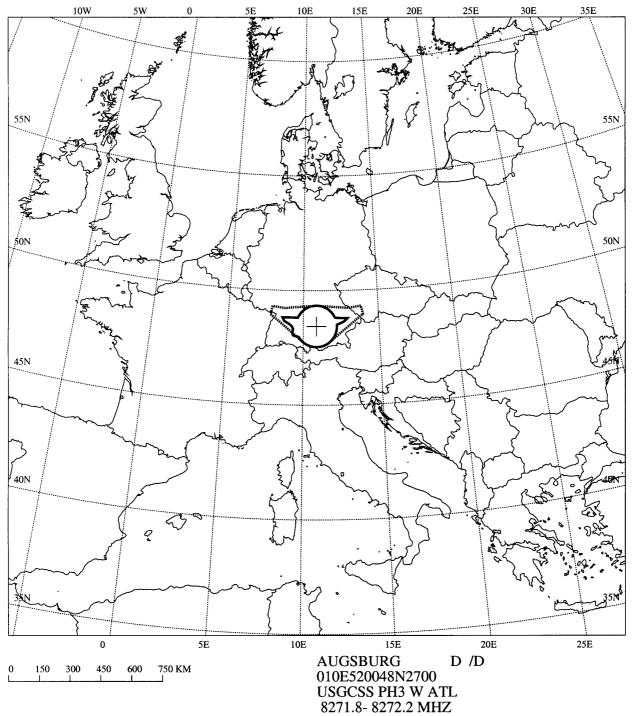
CONTOURS DE COORDINATION DE LA STATION TERRIENNE DE TRANSMISSION TRANSMITTING EARTH STATION COORDINATION CONTOURS CONTORNOS DE COORDINACION DE LA ESTACION TERRENA TRANSMISORA



510063451

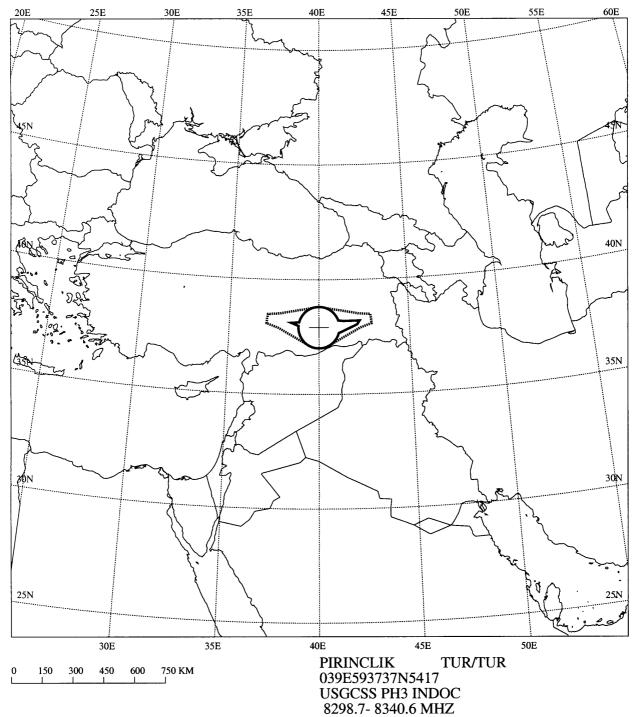
- 38 -CR/150–FES REC 848

CONTOURS DE COORDINATION DE LA STATION TERRIENNE DE TRANSMISSION TRANSMITTING EARTH STATION COORDINATION CONTOURS CONTORNOS DE COORDINACION DE LA ESTACION TERRENA TRANSMISORA



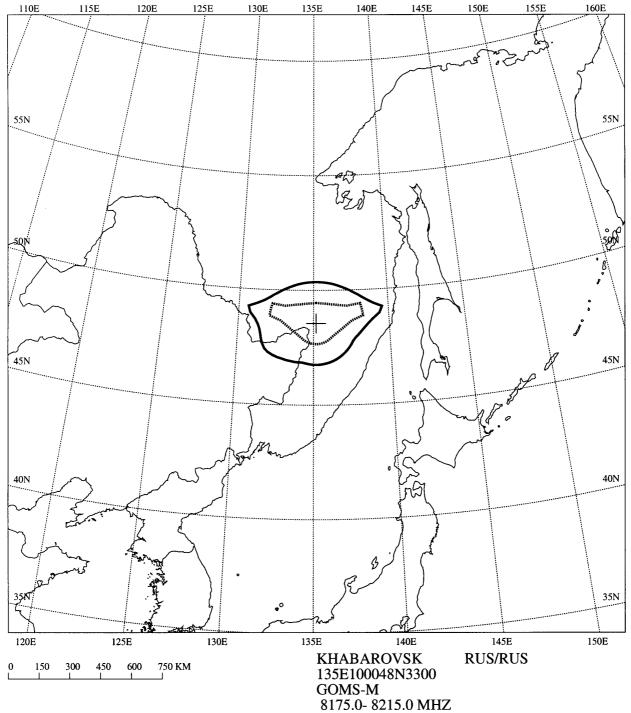
- 39 -CR/150–FES REC 848

CONTOURS DE COORDINATION DE LA STATION TERRIENNE DE TRANSMISSION TRANSMITTING EARTH STATION COORDINATION CONTOURS CONTORNOS DE COORDINACION DE LA ESTACION TERRENA TRANSMISORA



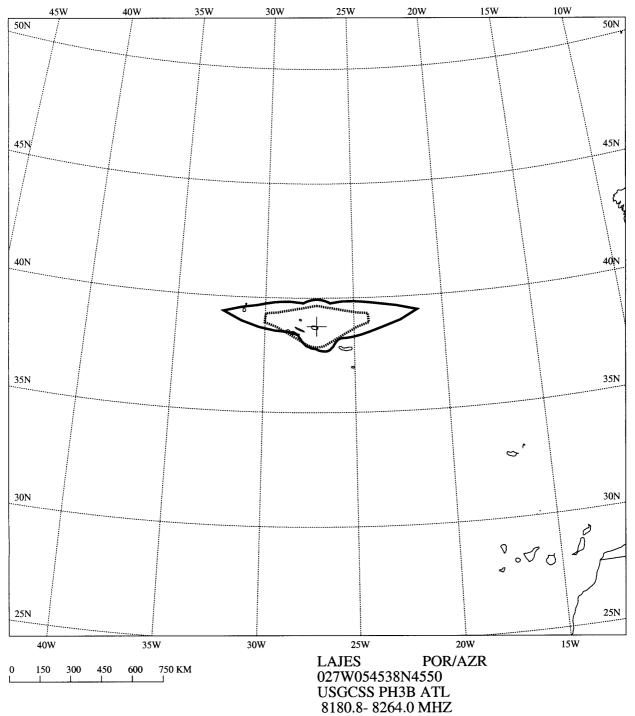
- 40 -CR/150–FES REC 848

CONTOURS DE COORDINATION DE LA STATION TERRIENNE DE TRANSMISSION TRANSMITTING EARTH STATION COORDINATION CONTOURS CONTORNOS DE COORDINACION DE LA ESTACION TERRENA TRANSMISORA



- 41 -CR/150–FES REC 848

CONTOURS DE COORDINATION DE LA STATION TERRIENNE DE TRANSMISSION TRANSMITTING EARTH STATION COORDINATION CONTOURS CONTORNOS DE COORDINACION DE LA ESTACION TERRENA TRANSMISORA



- 42 -CR/150–FES REC 848

CONTOURS DE COORDINATION DE LA STATION TERRIENNE DE TRANSMISSION TRANSMITTING EARTH STATION COORDINATION CONTOURS CONTORNOS DE COORDINACION DE LA ESTACION TERRENA TRANSMISORA

