

Terrestrial Workshop on the Preparation of Notices for Fixed and Mobile Services





5 - 9 October 2015, Seychelles

Overview of the notification workshop: Fixed and Mobile Services

- General guidelines on the preparation of notices for the Fixed and Mobile Services
 - Multiple links
 - Additional data items for some radiocommunication services
 - Reference documents for notification
- Exercises





Guidelines on the preparation of notices: Fixed and Mobile Services

- The identifying elements for fixed and mobile frequency assignment are:
 - frequency, geographical coordinates, class of station, designation of emission and operating hours;
 - unique identification code given by the administration.
- All notices submitted to the Bureau should be complete and validated by using either:
 - TerRaNotices
 - TerRaNV
 - Online validation (Beta)

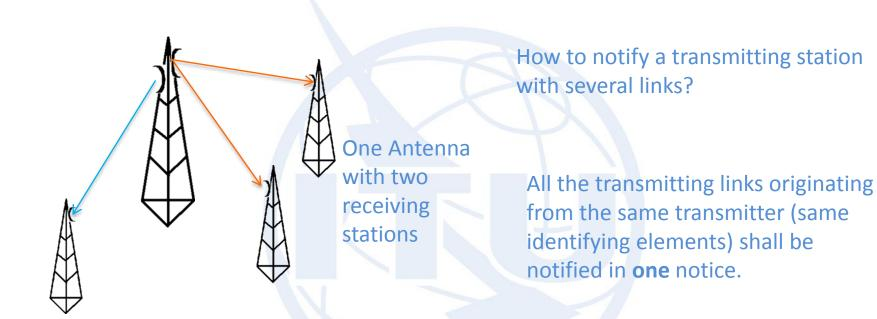
http://www.itu.int/ITU-R/terrestrial/OnlineValidation/Login.aspx

Incomplete notices are returned to the notifying administration





Multiple links



One Antenna with one receiving station





Additional data items for some radiocommunication services

- Call sign or station Identification is mandatory for:
 - fixed service in the bands below 28 MHz;
 - safety services (aeronautical, maritime, etc.);
- Call Sign if provided shall be in conformity with the Article 19, section III of RR and Appendix 42 to RR;

http://www.itu.int/en/ITU-R/terrestrial/fmd/Pages/identifications.aspx

- For frequency assignments that fall within bands shared on an equal basis with space services, the following data items are mandatory:
 - Elevation angle;
 - Antenna height;
 - Altitude of site above sea level;
 - Polarization;
 - The radiated power and maximum antenna gain shall be notified in isotropical values.





Reference documents for notification

Guidelines and examples of different FXM notice types:

http://www.itu.int/en/ITU-R/terrestrial/tpr/Pages/FXMNotices.aspx#FXMNotices

Preface to the BR IFIC

http://www.itu.int/en/ITU-R/terrestrial/brific/Pages/default.aspx

- For the workshop, the following documents are needed:
 - Fixed and Mobile notification exercises
 - Necessary bandwidth and class of emission
 - Class of stations

http://www.itu.int/en/ITU-R/terrestrial/workshops/assistSeychelles/Pages/default.aspx










FXM 01: Fixed service (point-to-point)



A point to point **micro wave link** in the **fixed service**:

T11 Notice Type Class of station: FX





FXM 01: Fixed service (point-to-point)

Prepare an electronic notice of frequency 14.93100 GHz used for the operation of fixed link based on the information below, for its recording in the Master Register.

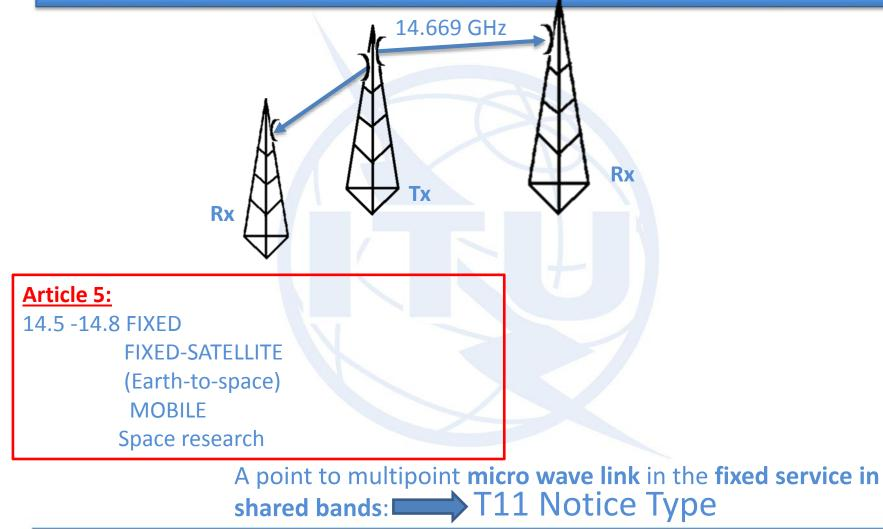
To prepare this notice we will use the "Wizard" functionality of TerRaNotices and we will select the administration of Seychelles (SEY) as the notifying administration and "FX" for class of station.

D7W		
28 MHz		
VICTORIA		
55°27'14"E - 4°37'26"S		
Preface Chapter IV, Section 7		
Maximum 3 months in advance		
Preface Chapter IV, Section 3		
To be provided by the Administration, if		
notified it shall be unique		
Antenna		
Directional		
1.2°		
295°		
30.2 dBW		
-11 dBW		
41.2 dB		
ST LOUIS HILL		





FXM 02: Fixed service (Point-to-Multipoint) in shared bands







5 - 9 October 2015, Seychelles



FXM 02: Fixed service (Point-to-Multipoint) in shared bands

Prepare an electronic notice of frequency 14.669 GHz, which falls within the bands shared on equal basis with the space services, used for the operation of two fixed links based on the information below, for its recording in the Master Register.

The two links are originating from the same transmitting station associated with two antennas.

To prepare this notice we will use the "New File" functionality of TerRaNotices and the functionality to add many antennas to a single notice.

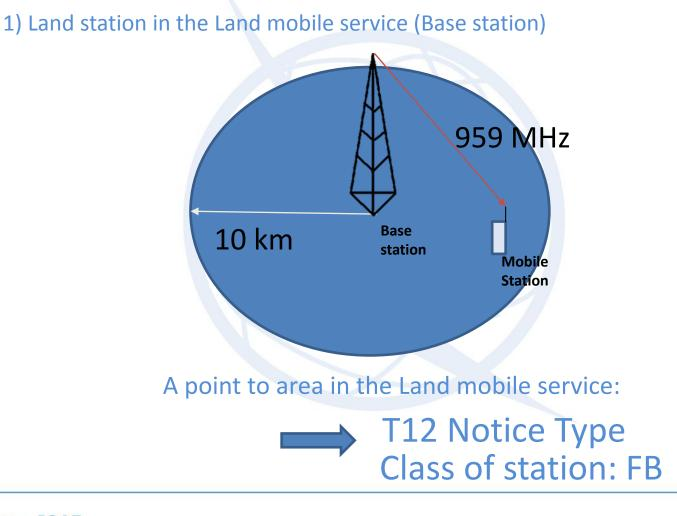
As the assigned frequency falls within the bands shared on equal basis with space services, the following fields are mandatory: Altitude of site above sea level, Height of Antenna above ground level, Elevation angle and Polarization.

	Class of Emission	G7WDT		
	Bandwidth	27.5 MHz		
	Transmitting antenna site name	ST LOUIS HILL		
	Coordinates of the transmitting antenna site	55°26'31"E - 4°37'06"S		
	Altitude of site above sea level	160 m		
	Date of bringing into use	Maximum 3 years in advance		
	Antenna 1			
	Height of the Antenna above ground level*	20 m		
	Antenna directivity	Directional		
	Azimuth of maximum radiation	115°		
	Beamwidth	1.5°		
	Polarization	Vertical		
	Elevation angle	-12°		
	Maximum antenna gain relative to isotropic antenna	42 dBi		
	Equivalent isotropically radiated power	31 dBW		
	Power delivered to the antenna	-11 dBW		
	Name of the location of the receiving station	VICTORIA		
	Coordinates of the receiving station	55°27'14"E - 4°37'26"S		
	Antenna 2			
	Height of the Antenna above ground level*	30 m		
	Antenna directivity	Directional		
	Azimuth of maximum radiation	273°		
	Beamwidth	1.5°		
	Polarization	Horizontal		
	Elevation angle*	-10°		
	Maximum antenna gain relative to isotropic antenna	43 dBi		
	Equivalent isotropically radiated power	32 dBW		
	Power delivered to the antenna	-11 dBW		
	Name of the location of the receiving station	BEAU VALLON		
_	Coordinates of the receiving station	55°25'38"E - 4°37'03"S		





FXM 03: Land mobile service (point-to-area)







FXM 03: Land mobile service (point-to-area)

1. Prepare an electronic notice file of frequency **959.000 MHz** assigned to a **base station** having a circular receiving area of a radius of 10 km for its recording in the **Master Register.**

Bandwidth	200 kHz
Class of emission	G7W
Transmitting antenna site name	VICTORIA
Location of transmitting station	55°26'55"E - 4°37'19"S
Nature of service	Preface Chapter IV, Section 7
Date of bringing into use	Maximum 3 months in advance
Address code	Preface Chapter IV, Section 3
Effective radiated power	30 dBW
Antenna directivity	Omnidirectional

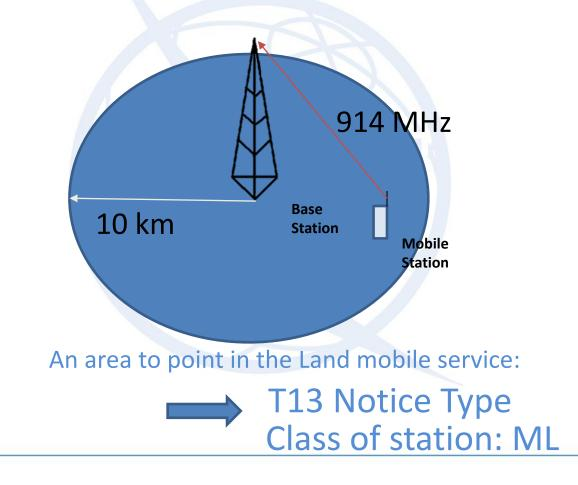
To prepare these notices we will first use "New Notice" functionality of TerRaNotices with SEY as the notifying administration and then we will use "Insert new notice" functionality of TerRaNotices. This functionality enables to have more than one notice in a file.





FXM 03: Land mobile service (area-to-point)

2) Mobile station in the land mobile service (Handset)







FXM 03: Land mobile service (area-to-point)

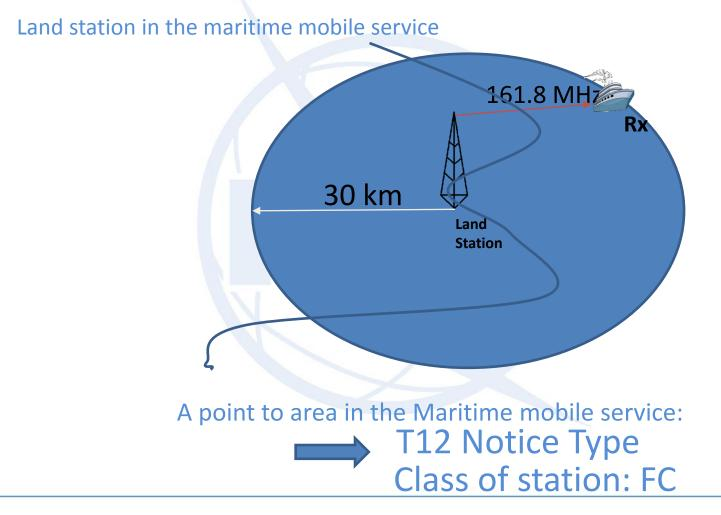
2. Prepare an electronic notice file of frequency **914.000 MHz** assigned to the associated Receiving **land mobile station** (handset) of the above base station, for its recording in the **Master Register.**

Bandwidth	200 kHz
Class of emission	G7W
Name of the location of the receiving station	VICTORIA
Coordinates of the receiving station	55°26'55"E - 4°37'19"S
Nature of service	Preface Chapter IV, Section 7
Date of bringing into use	Maximum 3 months in advance
Address code	Preface Chapter IV, Section 3
Radius	10 km
Effective radiated power	3 dBW
Antenna directivity	Omnidirectional





FXM 04: Maritime mobile Service (point-to-area)







FXM 04: Maritime mobile Service (point-to-area)

Prepare an electronic notice, for the recording in the Master Register of frequency 161.800 MHz assigned to a coast station open to public correspondence situated in **VICTORIA (SEY)** having a circular receiving area of a radius of 30 km.

For coast stations, Call sign or Station identification is mandatory. Station identification can be composed of any printable characters (max. 20). However, if Call sign is notified then it shall be in conformity with the provisions of Article 19 and Appendix 42.

To prepare this notice we will use "New Notice" functionality of TerRaNotices.

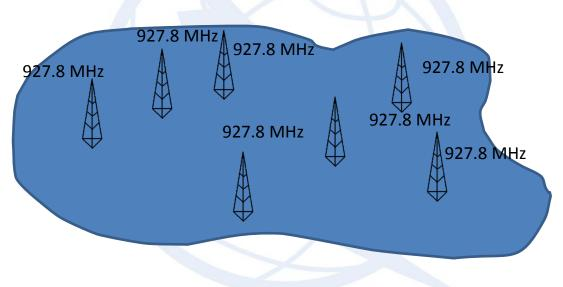
Bandwidth	16 kHz
Class of emission	F3EJN
Transmitting antenna site name	VICTORIA
Coordinates of the transmitting antenna site	55°27'41"E - 4°37'57"S
Power delivered to the antenna	14 dBW
Effective radiated power	17 dBW
Maximum Gain relative to a half wave dipole	3 dB
Call Sign	S7A70
Antenna directivity	Omnidirectional





FXM 05: Typical transmitting station

Several **base stations** using the same frequency and the same technical parameters in your country



T14 Notice Type Class of station: FB







FXM 05: Typical transmitting station

Prepare an electronic notice, for the recording in the Master Register of frequency **927.8 MHz** used by **several base stations** in your country using the information below.

Frequency assignments having the same technical characteristics operating within a given area can be notified in a single notice as a typical transmitting station under (RR.11.17). This provision does not apply to all service types (see RR 11.18-11.21B)

To prepare this notice we will use the "Wizard" functionality of TerRaNotices.

Necessary Bandwidth	200 kHz
Class of emission	G7W
Transmitting geographical area	Enter the country code to notify
Nature of service	Preface Chapter IV, Section 7
Date of bringing into use	Maximum 3 months in advance
Address code	Preface Chapter IV, Section 3
Power to the antenna	10 dBW
Radiated Power	25 dBW





FXM 06: Modifying a frequency assignment

Prepare an electronic notice to modify a frequency assignment which is already recorded in the Master register from your country.

For this exercise, we will select BR Assigned ID No 104006609 in order to Modify the Assigned Frequency 6.92 GHz to 6.892 GHz

To prepare this notice we will use "Open a Notice from the database" functionality of TerRaNotices.







FXM 07: Validating and identifying errors of a frequency assignment notice

Validate and identify the errors of the electronic notice file "FXM07_with error.txt".

To Validate and identify errors of a notice file, we will use "Open file" and "Validate Notice" functionalities of TerRaNotices.







FXM 08: Suppress a frequency assignment

Prepare an electronic notice to suppress a frequency assignment from the Master Register, which is no longer in operation.

For this exercise, we will select BR Assigned ID No 080181258.

To prepare this notice we will use "Open a Notice from the database" functionality of TerRaNotices.







Thank you for

your attention!

ITU – Radiocommunication Bureau Questions to <u>brmail@itu.int</u> or <u>brtpr@itu.int</u>

