

# **Resolution 49**

#### (Administrative due diligence)

## Creation of electronic submissions with SpaceCap software

Resolution 49 (RS49) Filing generated automatically from: Coordination request Notification AP30/30A (Part A and Part B) and AP30B (A6A and A6B)

Presented by Véronique Glaude



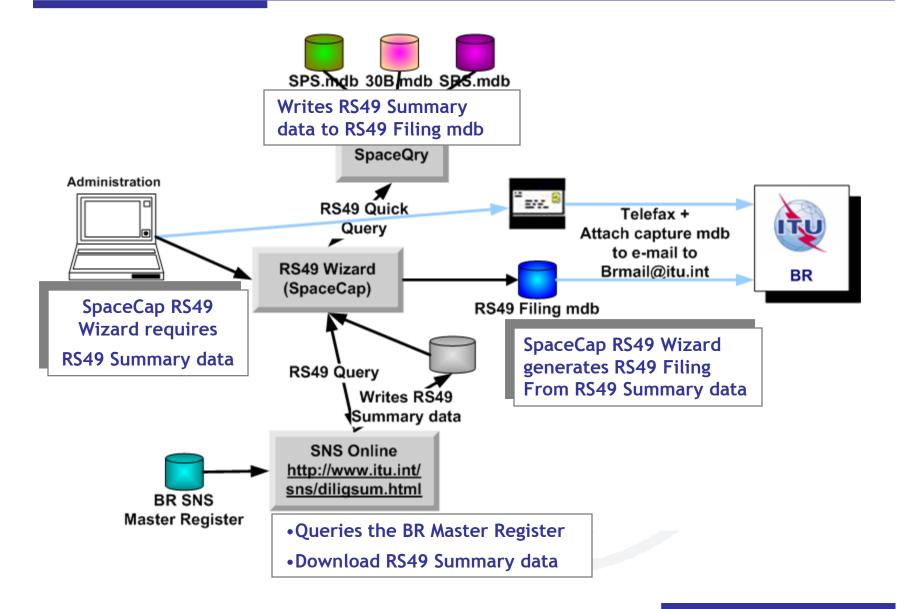
# **Resolution 49**

#### Administrative due diligence is applicable to some satellite radiocommunication services

For Planned services, RES49 filing can be created to submit due diligence on notices published in Special Sections: •AP30/E, AP30A/E, AP30-30A/E (Part A or Part B) •AP30B/A6A or AP30B/A6B, before WRC07 - AP30B/ Art.6 Sect. III

#### **RS49 Electronic Notification Procedure**







Step by step samples:

1/ Using SNS Online to get the RS49 summary data

2/ Using SpaceQry to get the RS49 summary data

1/ Step by step sample:

How to create a RES49 notice for assignments of an AP30/E (Part A) notice published using SNS Online (TIES account) to extract the RS49 summary data from the BR SNS Master Register

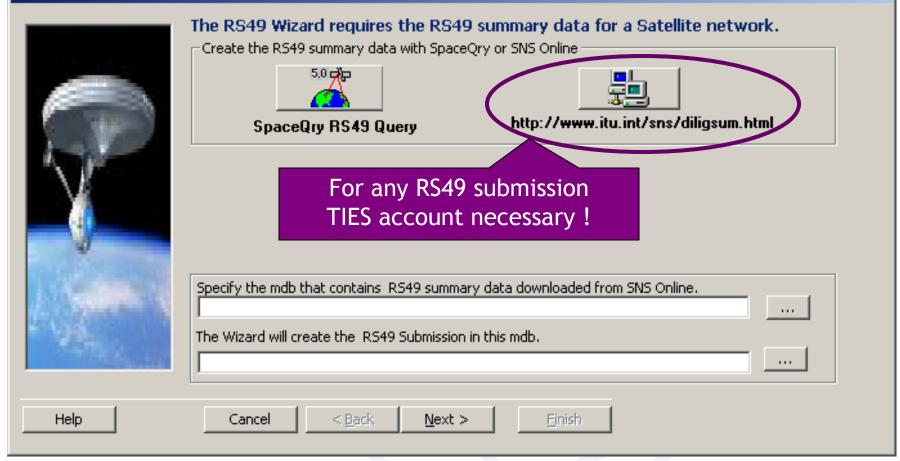
#### Starting SpaceCap software for RS49 data capture



📓 SpaceCapture V6 - [Set Notice Template]	
File Edit Tools Template Window Help	
SpaceCap Start Page - RS49 Due Diligence	2
Start Page Transaction Id:	
Set       Open Notice       Template	
to RS49	
New Notice	
Search	
BS49 Wizard Select RS49	
RS49 Wizard Select RS49 Wizard	
Current DB : C:\BR_SOFT\DATA\SPACECAP_V6.MDB Click on Notice Explorer to see a list of Notices, or New Notice to create one.	10:(



#### Resolution 49 Wizard



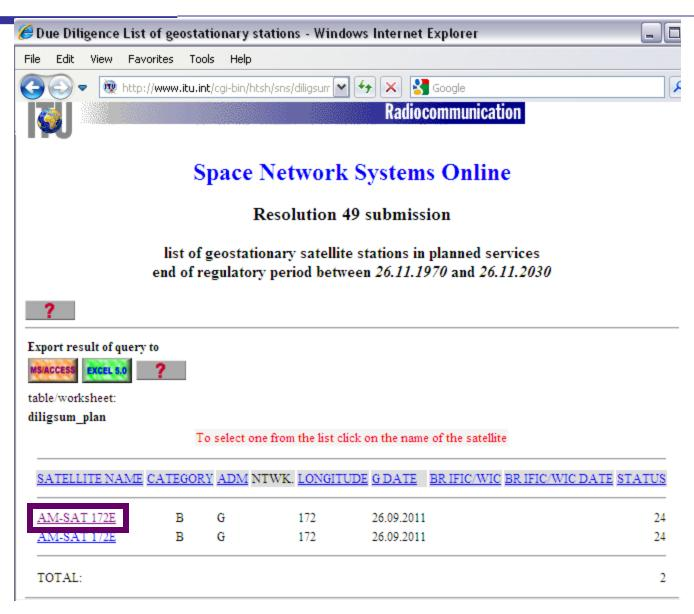
### Selecting criteria to list candidates to create a RS49 notice (2)



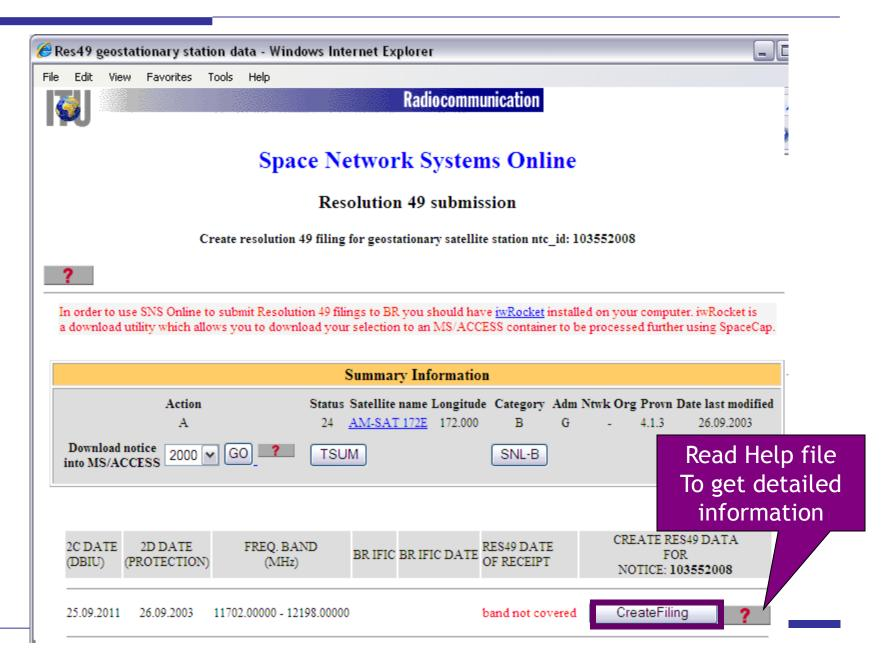
	🔗 Res49 Submission - Windows Internet Explorer	
	<u>File E</u> dit <u>V</u> iew F <u>a</u> vorites <u>T</u> ools <u>H</u> elp	
	🔄 🕤 🗢 🔯 http://www.itu.int/sns/diligsum.html	
	// Radiocommunication	
	Space Network Systems Online Select Planne	ed
	Resolution 49 filing (submission) Services	
	?	
Select a	criteria RESOLUTION 49: ADMINISTRATIVE DUE DILIGENCE - SEVION	
	Enter data, select category and satellite type or specify notice identifier	
	○ Non-Planned Services  ○ Planned Services/SOF	
	Satellite Name : AM-SAT 172E	
	Notifying Administration : or	
	Network Organization : 💉 Notice identifier :	
	Longitude (from) : 170 (to) : 180	
	Note that by default the "End of Regulatory Period" date is used for the selection. In case you wish to use "Date of Bringing into Use" window please check the radio button and indicate the values below	
	End of Regulatory Period O Date of Bringing into use	
	End of Regulatory Period from: 26.11.1970 to: 26.11.2030	
	dd.mm.yyyy dd.mm.yyyy	
	Select Cancel	

#### Selecting the notice to link the RS49 notice (3)

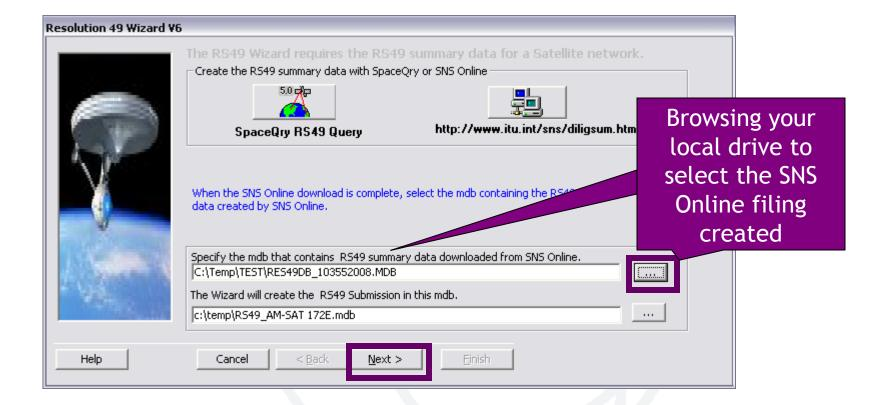




## Checking the data and create the filing for the selected notice (4)









Resolution 49 Wizard V6 - Introduction			
	The Resolution 49 Wiz Resolution 49 informa	ard will help you prepare an electronic submission of tion for the selected network.	
	A1f1. Adm: G	A1f3. Ntwk Org:	
1 Aler	A1a. Identity of the Satellite Network:	AM-SAT 172E	
	Geostationary	A4a1. Nominal 172 Longitude:	
	New RS49 Submission Modification of RS49		
Help	Cancel < <u>B</u> ack	K Einish	



Resolution 49 Wizard V6 - SpaceCraft Manufacturer					
		Enter the Spacecraft Manufacturer in	formation for this network.		
		BR41 Commercial Name of the Satellite: Spacecraft Manufacturer BR30 Name of the Spacecraft Manufacturer	MY COM NAME		
- Carl	M :	BR31 Date of Execution of the Contract	26.11.2010		
	10 M	BR32 Contractual "Delivery Window"	BR33 Number of Satellites Procured		
	From 26.11.2010 To 26.11.20 Note: You can use SpaceCap to add or r	nodify the Manufacturer Information later.			
Help		Cancel < <u>B</u> ack <u>N</u> ext >	Einish		

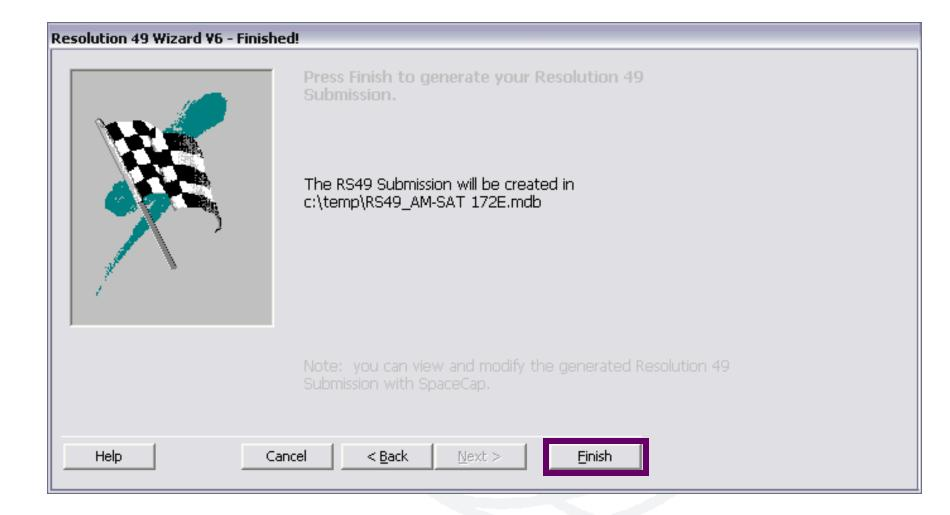


Resolution 49 Wizard V6 - Launch Services Provider				
Resolution 49 Wizard Vb	Enter the Launch Services Provider         Enter the Launch Services Provider         BR34 Name of the Launch Vehicle Provider         BR34 Name of the Launch Vehicle Provider         BR36 Date of Execution of the Contract         BR36 Date of Execution of the Contract         BR36 Date of Execution of the Contract         BR37 Anticipated Launch or In-Orbit "Delivery Window"         26.11.2010         To clear a date value, uncheck the appropriate checkbox.			
	BR38 Name of the Launch Facility       KOUROU         BR40 Geographical Coordinates         Longitude         Degrees       E/W Min Sec         Degrees       N/S Min Sec         Note:       You can use SpaceCap to add or modify the Service Provider Information later.			
Help	Cancel < <u>B</u> ack <u>N</u> ext > <u>Finish</u>			



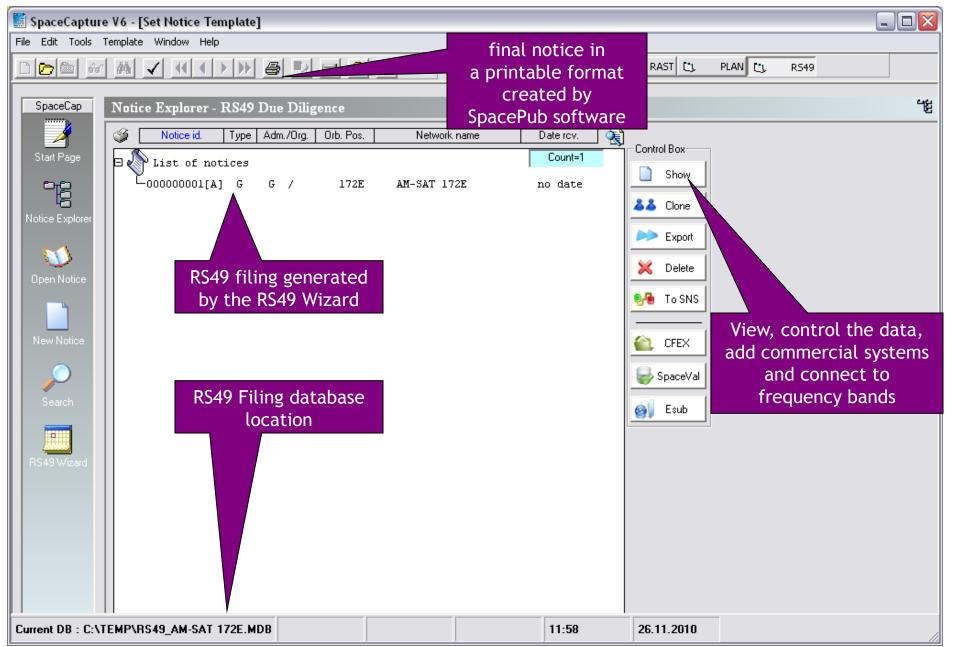
Resolution 49 Wizard V6 - Frequency Ranges Subject to Resolu	tion 49
Image: Frequency Range - R549 not Submitted         Date           Image: Frequency Range - R549 not Submitted         25.09           Image: Frequency Range - R549 not Submitted         25.000           Image: Frequency Range - R549 not Submitted         25.000           Image: Frequency Range - R549 not Submitted         25.000 </td <td>e Inuse Date Protection Ef 2011 26.09.2003 Select all Frequency Ranges for which you wish to submit Administrative Due Diligence (Resolution 49). Note: In case of frequency bands used by a Space Operation Service. If the Space Operation uses its own frequency allocation, Due Diligence is not required.</td>	e Inuse Date Protection Ef 2011 26.09.2003 Select all Frequency Ranges for which you wish to submit Administrative Due Diligence (Resolution 49). Note: In case of frequency bands used by a Space Operation Service. If the Space Operation uses its own frequency allocation, Due Diligence is not required.
	Warning! The frequency ranges which are not submitted for RS49 will be deleted from the Corresponding notice when the Date of Bringing into Use has passed.
	Clear Select All
Help Cancel < <u>B</u> ack <u>N</u> ext :	Einish





#### SpaceCap standard use for other data capture





2/ Step by step sample:

How to create a RES49 notice for assignments of an AP30B/A6A notice published using SpaceQry to extract the RS49 summary data from a 30B.mdb database

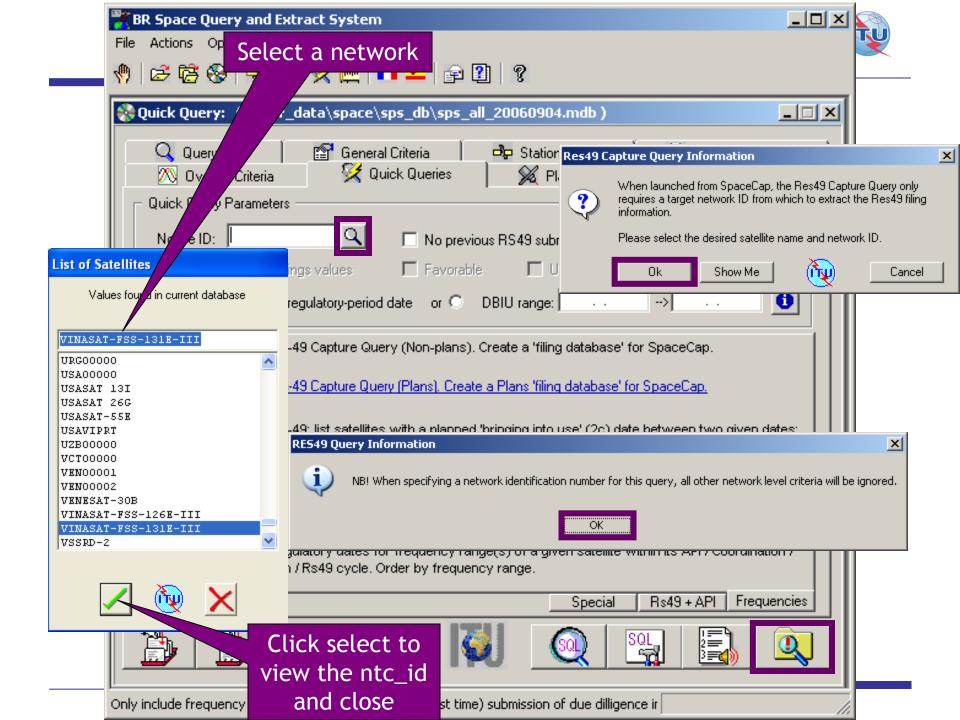
#### Starting SpaceCap software for RS49 data capture



📓 SpaceCapture V6 - [Set Notice Template]	
File Edit Tools Template Window Help	
SpaceCap Start Page - RS49 Due Diligence	2
Start Page Transaction Id:	
Set       Open Notice       Template	
to RS49	
New Notice	
Search	
BS49 Wizard Select RS49	
RS49 Wizard Select RS49 Wizard	
Current DB : C:\BR_SOFT\DATA\SPACECAP_V6.MDB Click on Notice Explorer to see a list of Notices, or New Notice to create one.	10:(



#### **Resolution 49 Wizard** The RS49 Wizard requires the RS49 summary data for a Satellite network. Create the RS49 summary data with SpaceQry or SNS Online 5.0 📬 🚌 SpaceQry RS49 Query http://www.itu.int/sns/diligsum.html For any RS49 submission Specify the mdb that contains RS49 summary data downloaded from SNS Online. ... The Wizard will create the RS49 Submission in this mdb. ... < Back Help Cancel Next >Finish





BR Space Query and Extract System					
File View Window Help					
) 🖻 🔂 🚱 🗐 🕺 🛠 陆 💶 🎫 😭 🕲 🤗					
🖬 Resolution-49 Capture Query					
RS49 Search Criteria					
Adm Code: Network ID: 104559003 Orbital Position Range:					
Sat Type: Notif Reason: 2C-Date Range:					
No previous RS49 submission: 🗖					
RS49 Search Results (total count: 1)					
Satellite Name RS49 Capture File Creation					
VINASAT-FSS-131E-III       The RS49 Capture database for this network has been created successfully.         FYI, There is no existing RS49 submission for network: 104559003         The database has been stored as: c:\br_soft\Data\RS49_VINASAT-FSS-131E-III.mdb					
Date Minimum In Use (in M					
04.06.2012 4500.00000 4800.00000 30.10.2007 2606 30.10.2007 group					
04.06.2012 6725.00000 7025.00000 30.10.2007 2606 30.10.2007 values					
SRS: MS-Access					

#### Getting linked notice data locally from SpaceQry software (2)



SpaceCapture V6 - [Set Notice Template]		
File Edit Tools Template Window Help	🚽 🦿 🛅 🔄 CR/NOTIF C1, API C1, RAST C1, PLAN C1, R549	
SpaceCap RS49 Wizard Start Page Transaction Id:		
Open Notice		
New Notice	The RS49 Wizard requires the RS49 summary data for a Satellite network. Create the RS49 summary data with SpaceQry or SNS Online SpaceQry RS49 Query http://www.itu.int/sns/diligsum.html	
Search RS43 Wizard	Continue ==>       Ioad the Spacedry download is completely lick the continue button to load the RS49 summary data created by SpaceQry.         Specify the mdb that contains RS49 summary data downloaded from SNS Online.	
103 - C	The Wizard will create the R549 Submission in this mdb.	
	Cancel < B k Next > Einish	
Current DB : C:\BR_SOFT\DATA\SPACECAP_V6.MDB	10:31 AM 20.08.2010	



#### **Resolution 49 Wizard V6 - Introduction**



Help

The Resolution 49 Wizard will help you prepare an electronic submission of Resolution 49 information for the selected network.

A1f1. Adm: VTN	A1f3. Ntwk Org:			
A1a. Identity of the Satellite Network:	VINASAT-FSS-131E-III			
Geostationary	A4a1. Nominal 131.8 Longitude:			
New RS49 Submission Modification of RS49				
Cancel < Back	Next > Einish			



#### Resolution 49 Wizard V6 - SpaceCraft Manufacturer



Enter ti	he S	pacecraft	t M	lanufacturer	information	for	this network.
----------	------	-----------	-----	--------------	-------------	-----	---------------

BR41 Commercial Name of the Satellite:	MY COM NAME
Spacecraft Manufacturer BR30 Name of the Spacecraft Manufacturer	MY MANUFACTURER
BR31 Date of Execution of the Contract	20.08.2010
BR32 Contractual "Delivery Window"	BR33 Number of Satellites Procured
From 20.08.2010 To 30.08.20	no <b>1</b>

Note: You can use SpaceCap to add or modify the Manufacturer Information later.



Cancel



<u>N</u>ext >



Einish



#### Resolution 49 Wizard V6 - Launch Services Provider

Cancel

< <u>B</u>ack

 $\underline{N}ext >$ 



Help

Enter the Launch Services Provider for this Network.				
Launch Services Provider				
BR34 Name of the Launch Vehicle Provider       BR35 Name of the Launch Vehicle         MY LAUNCHER       ARIANE 44L OR 5				
BR36 Date of Execution of the Contract     BR37 Anticipated Launch or In-Orbit "Delivery Window"       20.08.2010     From     20.08.2010     To     30.08.2010				
BR38 Name of the Launch Facility KOUROU				
BR40 Geographical Coordinates				
BR39 Country/Location				
Note: You can use SpaceCap to add or modify the Service Provider Information later.				

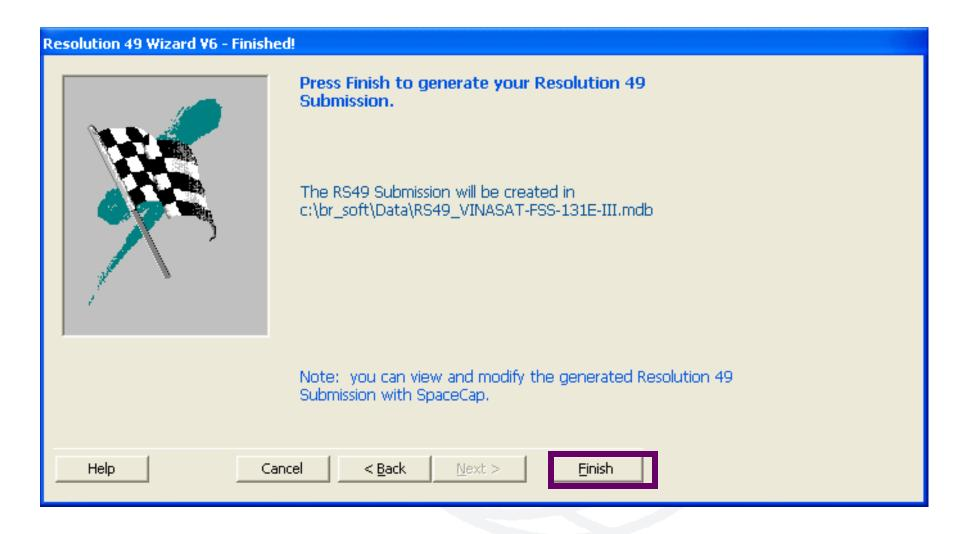
Einish



Resolution 49 Wizard V6 - Frequency Ranges Subject to	Resolution 49		
→         →         Frequency Range - R549 not Submitted           +         →         04500.00000 to 04800.00000           +         →         06725.00000 to 07025.00000           +         →         10700.00000 to 10950.00000           +         →         11200.00000 to 11450.00000           +         →         12750.00000 to 13250.00000	Date Inuse 04.06.2012	Date Protection Ef 30.10.2007	Select all Frequency Ranges for which you wish to submit Administrative Due Diligence (Resolution 49). Note: In case of frequency bands used by a Space Operation Service. If the Space Operation uses its own frequency allocation, Due Diligence is not required. Warning! The frequency ranges subject to Res49 which are not submitted for
Help     Cancel     < Back	<u>N</u> ext >	Einish	Res49 will be deleted from the corresponding notice when the Date of Bringing into Use has passed. Clear Selection

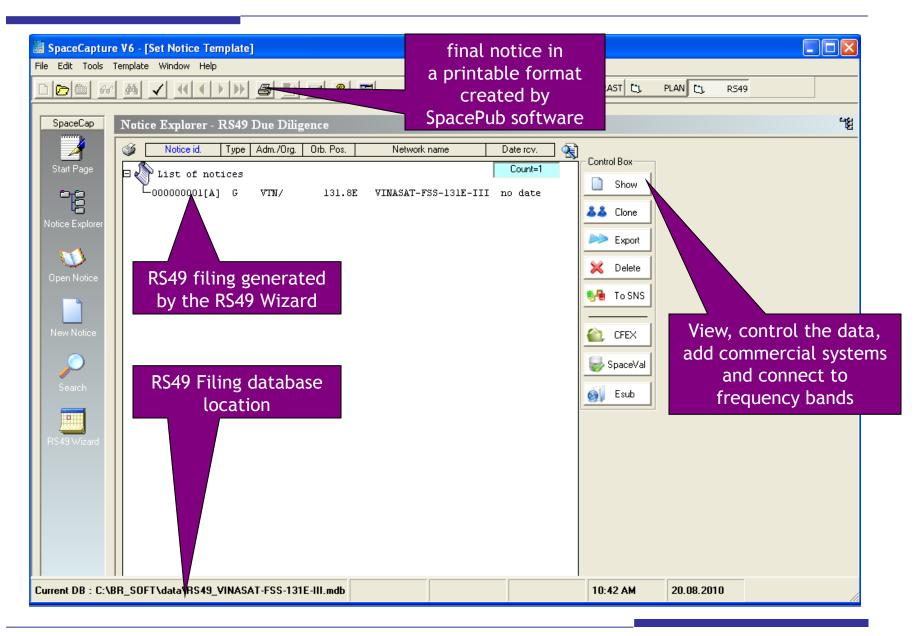
# Finishing the RS49 wizard and viewing the notice created in SpaceCap for control and modification





#### SpaceCap standard use for other data capture







# The electronic RS49 notice is then ready to be submitted to the BR!

For more information: http://www.itu.int/ITU-R/go/space-plans-res49/en SpaceCap software: http://www.itu.int/en/ITU-R/software/Pages/spacecap.aspx

## **Questions?**

Main contact person for Space Plan Services: <u>Mitsuhiro.Sakamoto@itu.int</u>