

## Mapping project in AKOS

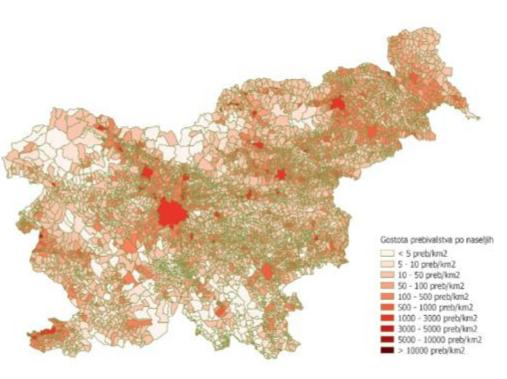
Mag. Tanja Muha Marko Simončič **Budva, 27.9.2016** 

27.9.2016, Budva



#### **Basic information about Slovenia**

Basic statistics about Slove	enia
Population	2.062.874
Area (in km²)	20.274 km²
Number of municipalities	212
Number of urban municipalities	11
Number of settlements	6036
The average population density	102 inh./km <sup>2</sup>
Average altitude	556.8 m
Highest point	2.864 m
Number of households	851.289
Average household size	2.42





In 2004 Slovenian Surveying and Mapping Authority started with the development of the central database, called consolidated cadastre of public infrastructure.

Data included:

- Real estate and owners
- Public utility infrastructure, such as roads, railways, sewage, water, electricity, and other
- Electronic communications network connection points

CONSOLIDATED CADASTRE OF PUBLIC INFRASTRUCTURE - February 2013		
Roads	Object	139.543
Railways	Object	7.526
Airports	Object	89
Harbours	Object	1.096
Cable railways	Object	164
Electric energy	Object	1.391.296
Natural gas	Object	387.879
Heat energy	Object	67.738
Oil	Object	214
Water supply	Object	886.337
Sewer	Object	702.296
Waste	Object	3.758
Green surfaces	Object	0
Water infrastructure	Object	7.844
Natural resources	Object	0
Electronic communications	Object	2.427.668



## Public view of Consolidated cadastre of public infrastructure





#### Article 14 of Electronic Communications Act (ZEKom-1) (entry in the register)

- (1) The owner of a communications network and associated infrastructure referred to in the second paragraph of Article 9 of this Act must supply information on the types and location of the networks, and of the facilities as far as they form part of the associated infrastructure, directly to the body responsible for surveying and mapping, for the purpose of in the register of infrastructural networks and facilities, in accordance with the regulation governing entry in this register. Every amendment to this information shall be reported to the competent body within three months of its occurrence.
- (2) The owner of a public communications network and associated infrastructure must, in addition to the information referred to in the preceding paragraph, supply information on the existing state of affairs and the capacity of the network termination point directly to the body responsible for surveying and mapping, for the purpose of entry in the register referred to in the preceding paragraph, in accordance with the regulation referred to in the preceding paragraph. Every amendment to this information shall be reported to the competent body within three months of its occurrence. The information contained in the record of the existing state of affairs and the capacity of the network termination point shall not be public. In addition to the body responsible for surveying and mapping, the Agency shall have access to all the information entered pursuant to this paragraph for requirements relating to implementation of this Act, as shall the bodies responsible for the implementation of Article 11 of this Act. The Agency shall, by means of a general act, prescribe in detail the information to be entered and the method of collection of any business secrets of owners, and regulate other matters arising from implementation of this provision.
- (3) The Agency may, for requirements relating to implementation of this Act, require persons liable under the first paragraph of this Article to **supply information on the availability of the networks and facilities** referred to in the first paragraph of this Article, on which it shall keep its own records, and allow interested parties to inspect this information in relation to procedures it is conducting.



## Article 15 of Electronic Communications Act (ZEKom-1) (supervision)

The Agency **shall oversee the implementation of the provisions** of this Chapter and of the regulations and acts issued pursuant thereto, and cooperate with the inspectorate responsible for construction in doing so.

The Agency has a possibility to act as a supervisor whether the input data is reported or not and if the data is correct. The fine for the medium or large firm (in case they don't report data) is **from 50.000** - **400.000** €.



# Legal background for mapping of electronic communications

AKOS was included into the mapping project in 2012, together with the Ministry of education, science and sport – Directorate for the Information Society and The Surveying and Mapping Authority of the Republic of Slovenia

On the basis of the Electronic Communications Act, AKOS adopted secondary legislation in order to make sure that business secret of the owners of infrastructure will be protected.

#### General act on entry, collection and access to data in the register of infrastructural networks and facilities.

- Dealing with more detailed prescriptions of the legal
- Classification of the users of data
- Exchange Format

Input attributes give the description of the termination point and they need to report: ID number, type of change, cadastral code, code of building inside the cadastral unit, ID of the building address, address connected to the ID, household, type of connection (fibre, coax, copper, wireless), maximum number of possible connections on the building, minimum capacity, active connection (yes/no), ID number of the owner of the broadband connection, coordinates from the state coordinyte system

#### Public view

Users with lowest priority: each user of the register has the public view, which contains information if the building has the connection point or not

#### Owners of the infrastructure

Users with medium priority: owners of the infrastructure who report data can access their own data and public access

#### **Overall access**

users with top priority: mapping authority, relevant ministry and NRA; for the purpose of the mapping, analysis, geographic segmentation, designation of white areas; establishing the economic interest database.

General act on entry, collection and access to data in the register of infrastructural networks and facilities - <u>http://www.uradni-list.si/1/objava.jsp?urlurid=20133890</u>



splošno iskanje

>> Napredno iskanje

Počisti polje

stegne 7

lšči

>> Pomoč

### Publically available information about possible capability

Katastrska občina	Številka stavbe	Katastrski vpis	Število delov stavbe	Vrednost nepremičnine	Grafični prikaz	
1738 DRAVLJE	1584	DA	76	na voljo samo za del stavbe		-
Legenda:	Podatki Registr		Podatki Katastra s	tauk Dadaki davat	upravljavcev	
	čina 1738 številk	-	POUALKI KALASURA	Podatki drugil	rupravijavcev	
Podrobni pod		a stavbe 1504				
NASLOV STAVBE			Ljubljana, Stegne 7		1	
	POVRŠINA STAVBE	(M2)	6445,9			
	JIŠČA POD STAVBO	· · · /	1431			
DEJANSKA RABA		((12)	nestanovanjska			
ŠTEVILO ETAŽ			7			
ŠTEVILKA PRITLI	ČNE ETAŽE		2			
VIŠINA STAVBE (	(M)		25,4			
LETO ZGRADITVE	E		1979			
LETO OBNOVE ST	REHE		2008			
LETO OBNOVE F	ASADE		-			
MATERIAL NOSIL	NE KONSTRUKCIJE		2 - beton, železobeton			
DVIGALO			Da			
VRSTA OGREVAN	AL		1 - daljinsko ogrevanje			
PRIKLJUČEK NA V	VODOVODNO OMRE	ŽJE	Da			
PRIKLJUČEK NA I	ELEKTRIČNO OMRE	ŽJE	Da			
PRIKLJUČEK NA I	KANALIZACIJSKO O	MREŽJE	Da			
PRIKLJUČEK NA (	OMREŽJE PLINOVO	DA	Ne			
PRIKLJUČEK NA (	OMREŽJE ZA KABEI	SKO TV	Da			
VRSTA (TIP) STA	VBE		1 - samostoječa stavba			
NAČIN TEMELJEN	ALF		1 - pasovni, točkovni ten	nelji		
PRIKLJUČEK NA 1	TEHNOLOŠKI PLIN		Ne			
	INDUSTRIJSKI TOK		Da			
	KOMPRIMIRAN ZRAI	ĸ	Ne			
ČISTILNA NAPRA	VA		Ne			
1	kopasovnem inte	rnetu				
OMOGOČENA ZMO	OGLJIVOST		100 Mb/s			



Guidance and content of cadastre of the communications networks and associated facilities

Type of data needed to be provided directly to the Surveying and Mapping Authority

The installations of communication networks and associated infrastructure which must be recorded in cadastre:

- The communication line of the same type and the same owner on the sam route and the same position withy type indication (coax, copper, fibre)
- Cable ducts
- Shaft
- Base stations
- Radio station
- Antenna tower,
- Telecommunications distribution cabinet
- The area of communications facilities



Later on, <u>AKOS establish its own database</u>, with all the inputs, which are already available and with the additional data collected from owners of electronic communications infrastructure, in order to get complete picture of the networks available in Slovenia.

Own database have a lot of advantages:

- reusing already collected data
- adding different information and various databases (FWBA, base stations, MDFs, etc.)
- responsive database
- flexible
- open source



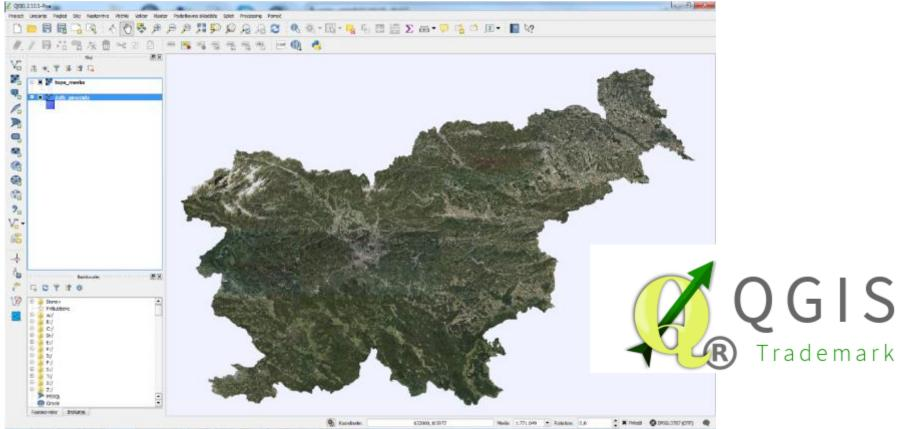
PostgreSQL is a powerful, open source objectrelational database system. It has more than 15 years of active development and a proven architecture that has earned it a strong reputation for reliability, data integrity, and correctness.



PostGIS is a spatial database extender for <u>PostgreSQL</u> object-relational database. It adds support for geographic objects allowing location queries to be run in SQL.

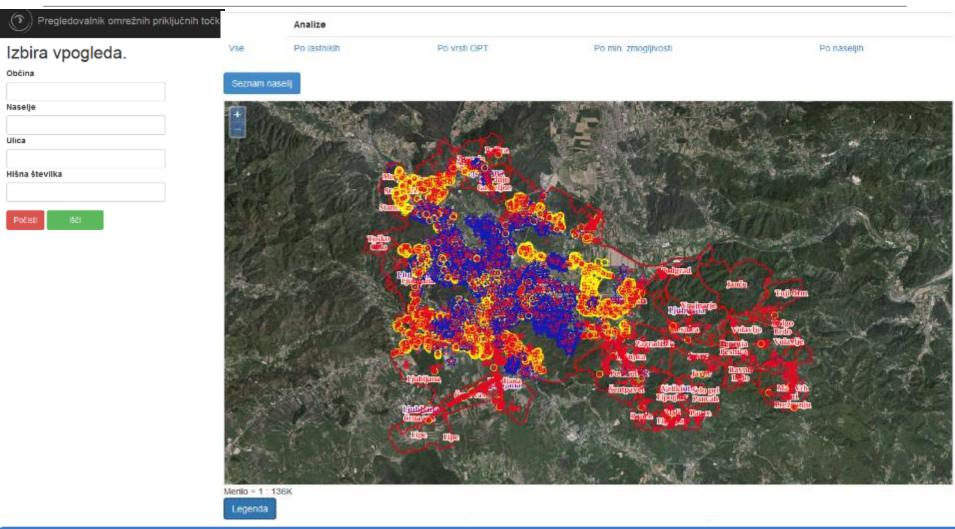


AKOS is using free and open source Geographic Information System –
QGIS as a tool to show results of various analysis and complex research.





#### **AKOS internal webviewer**





#### AKOS internal webviewer

11	Tehnologija	11 Lastnik 11	Aktiven	1 Minimalna zmogljivost	
1335	kabelski priključek	EVJ ELEKTROPROM trgovina, proizvodnja, instalacije d.o.o.	No	3 Mbps	Podrobno
76037	bakrena parica	TELEKOM SLOVENUE, d.d.	Da	30 Mbps	Podrobno
azano 1 do 2 od	2 zapisov			Pa	ejšnji 1 Nasle
1 · · ·	S Cont		3/ 200	The second second	Start Start
		Land Alash			the state
F. J	1 the second			1 1 1 1 1 1 1 1 1 1 1 1 1 1 1 1 1 1 1	S'A'
			- A - I	1 1 6 8 4	1
(A.C.)		115 B	V	and the second s	Carl State of the
Deserve in the				2 0 0 0 0 0 0 0 0 0 0 0 0 0 0 0 0 0 0 0	av all
Linga				A DECEMBER OF	- Te
Linga					
Linga				Children of the second s	
Laniga				TE	
				STATE	
Liniga				TE	
				TE	
が				TE	
				TE	
が				TE	
が				TE	
				TE	

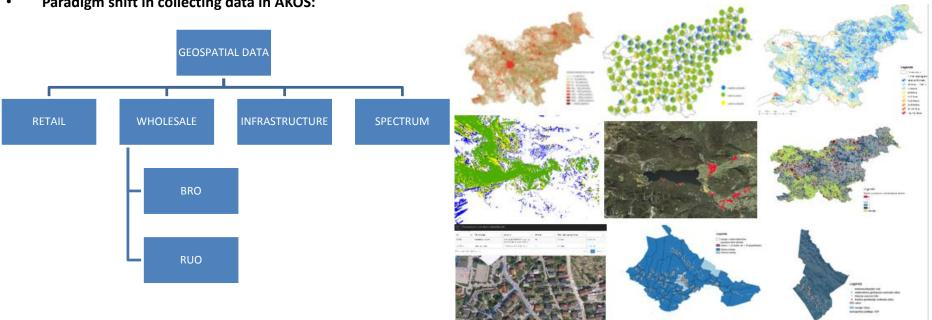


Legend



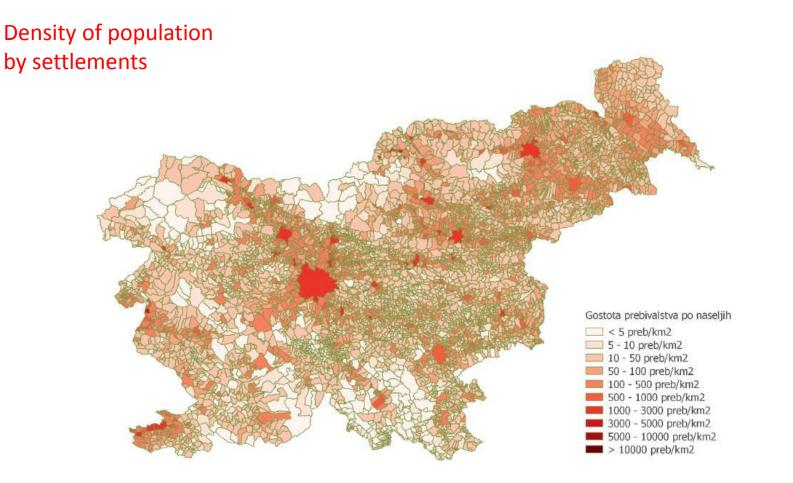
### Paradigm shift in collecting data in AKOS

AKOS establish its own database, with all the inputs, which are already available and with the additional data collected from owners of electronic communications infrastructure, in order to get complete picture of the networks available in Slovenia. It is based on free and open source software (Quantum GIS, PostgreSQL, PostGIS).

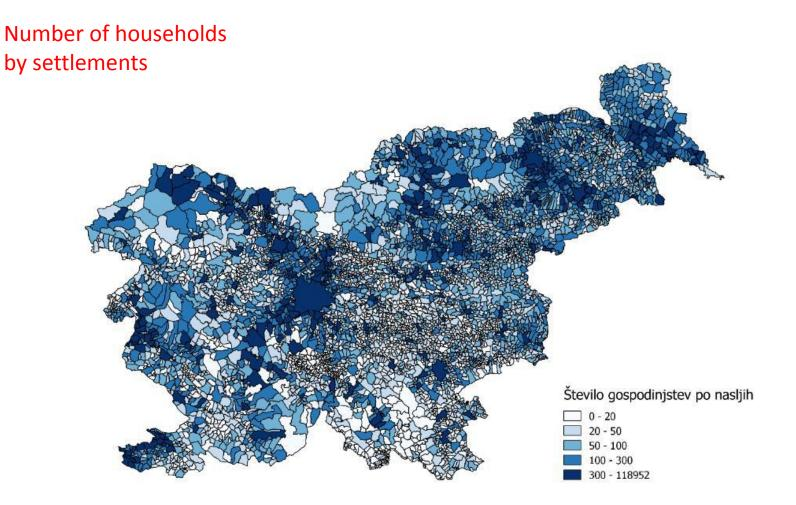


Paradigm shift in collecting data in AKOS:

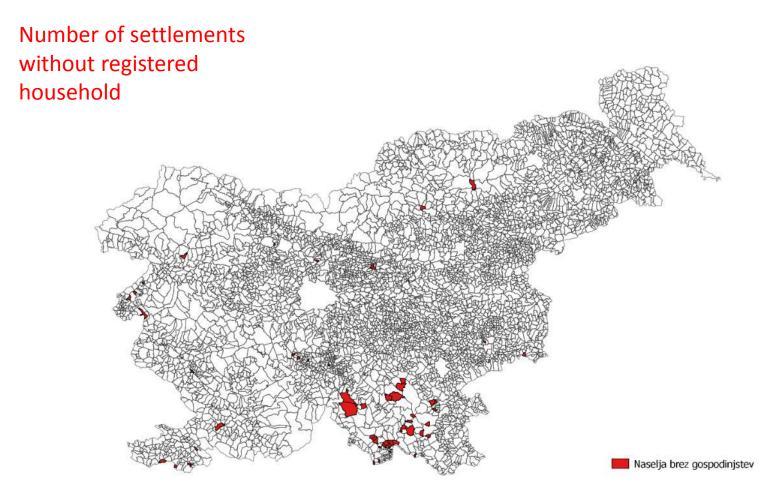




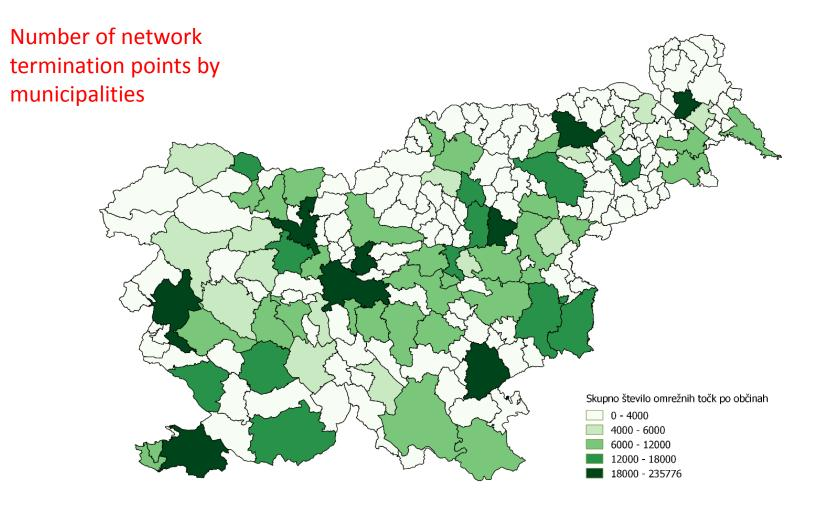




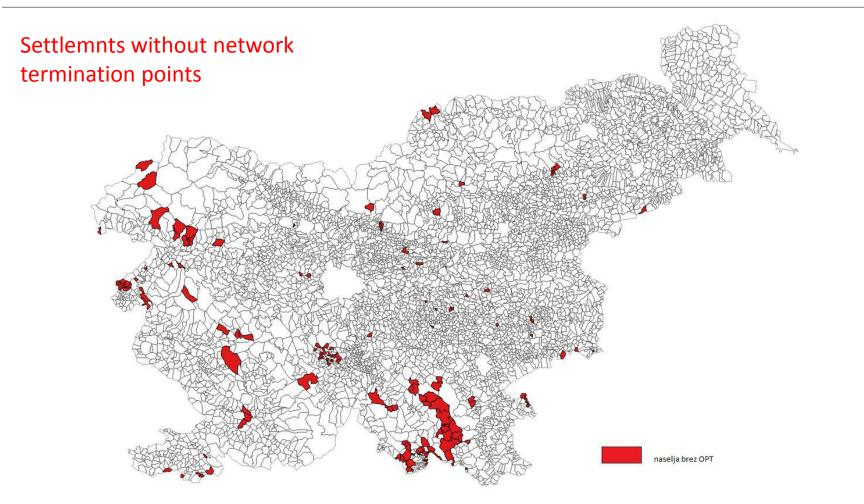




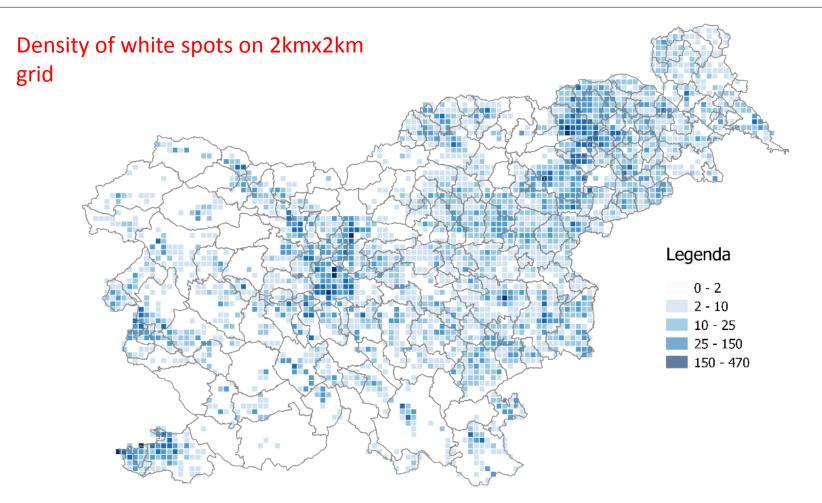




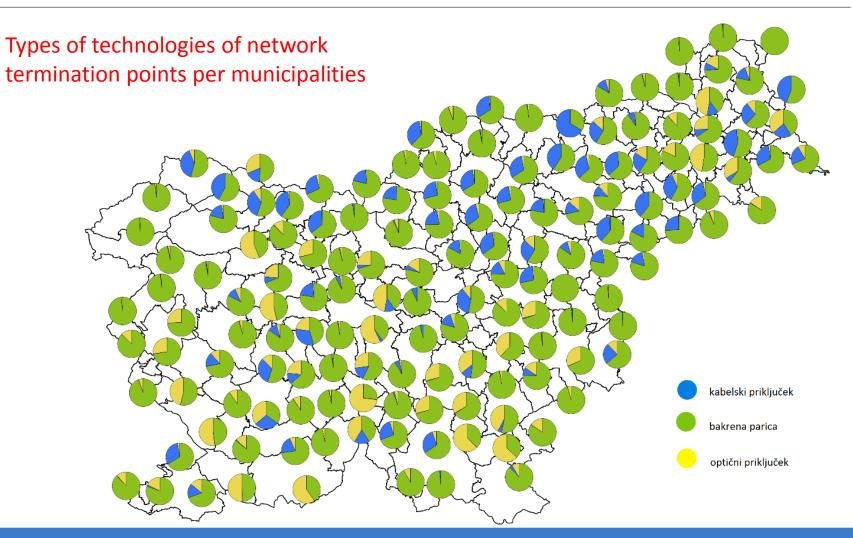




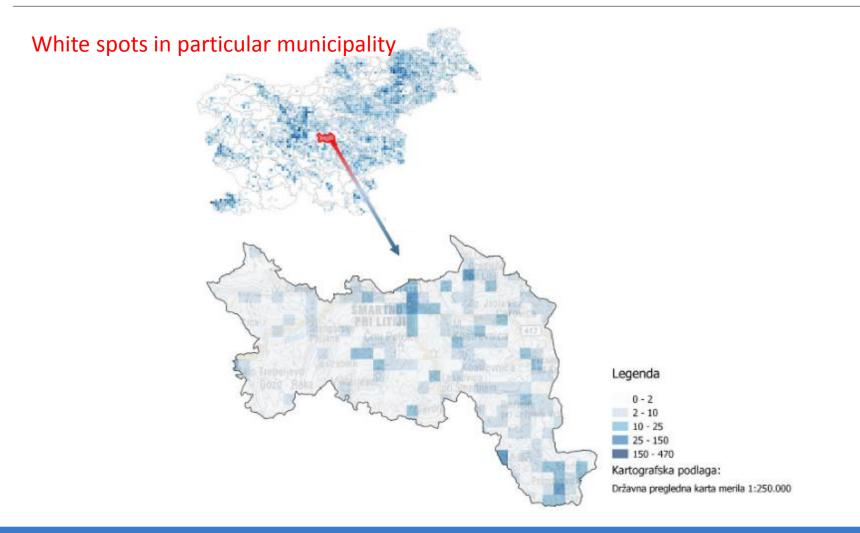








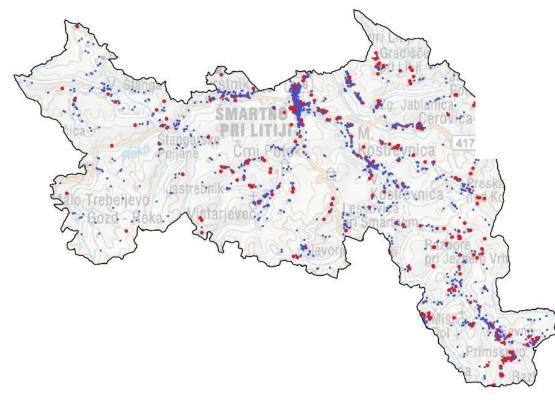








## Households in municipality with and without network termination point

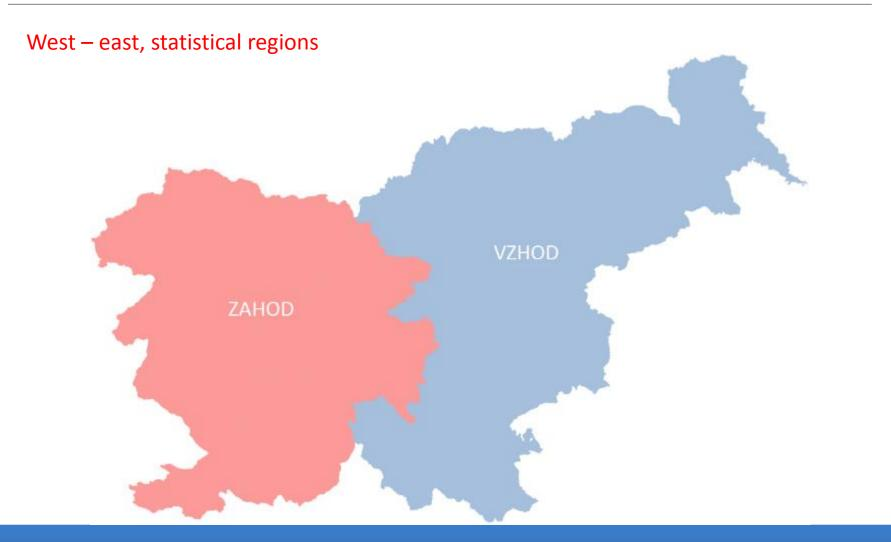


#### Legenda

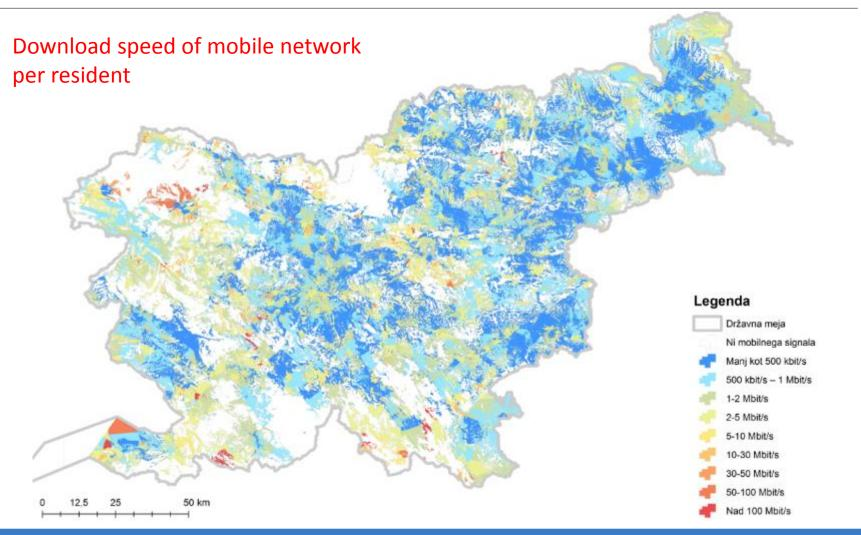
- gospodinjstva z OPT
- gospodinjstva brez OPT
- Kartografska podlaga

Državna pregledna karta merila 1:250.000

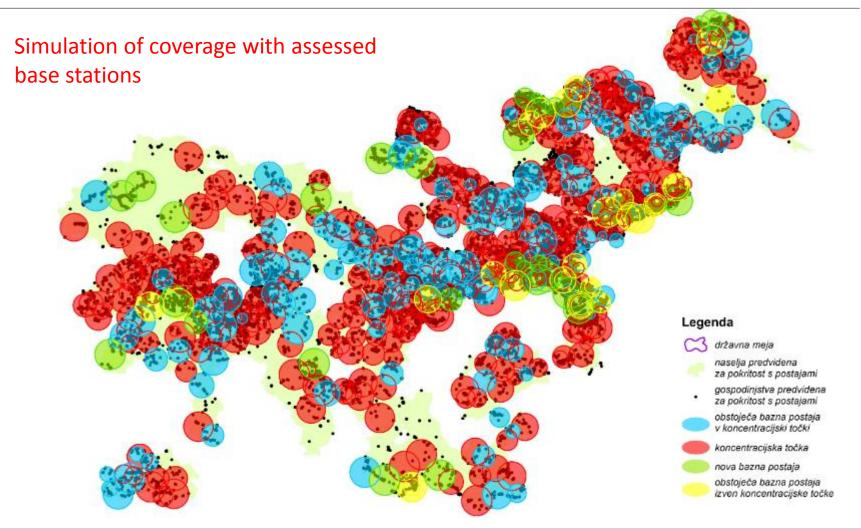




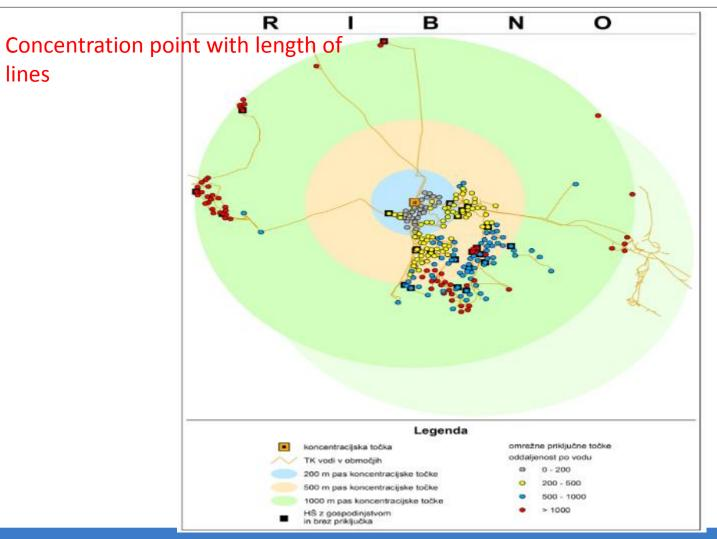




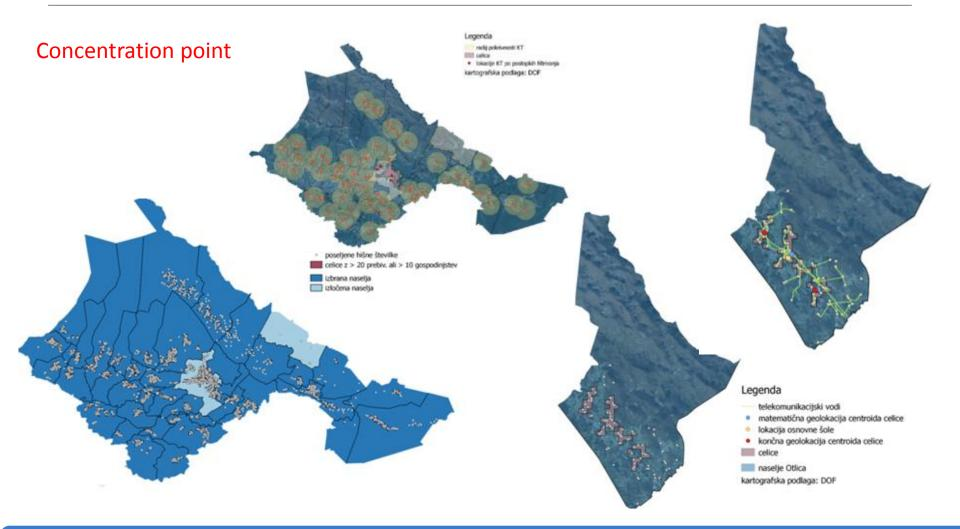




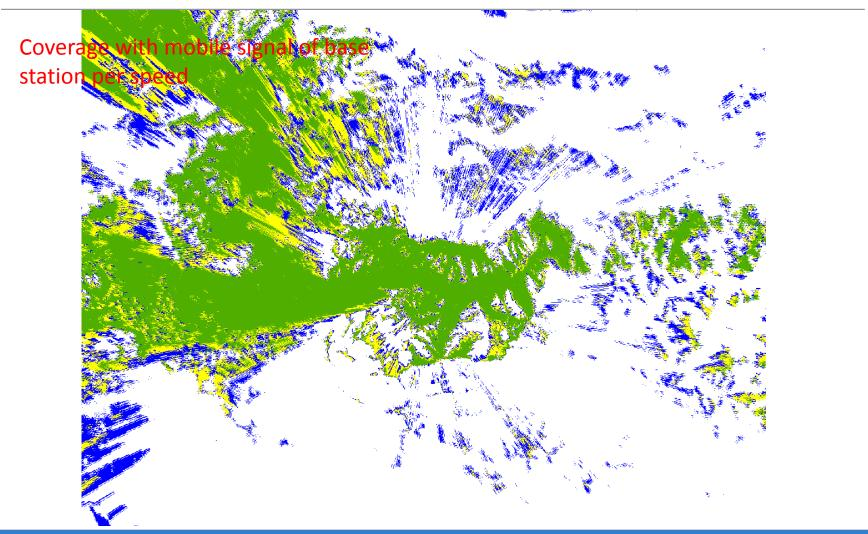




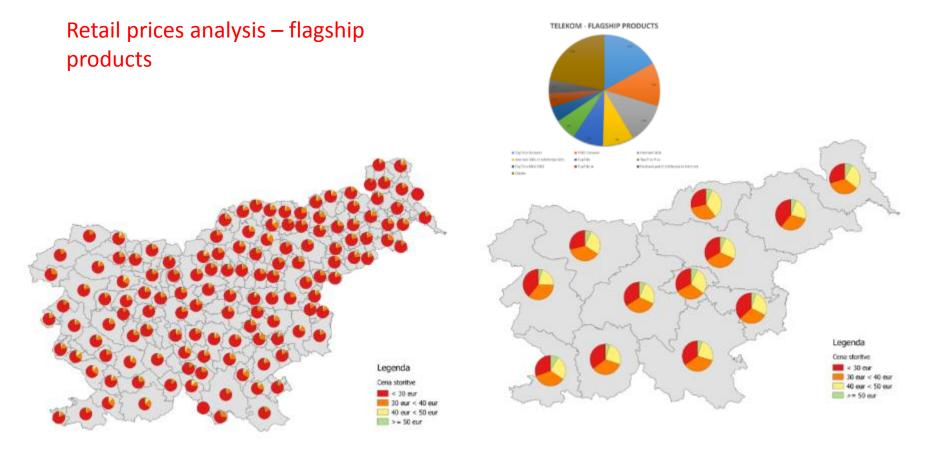




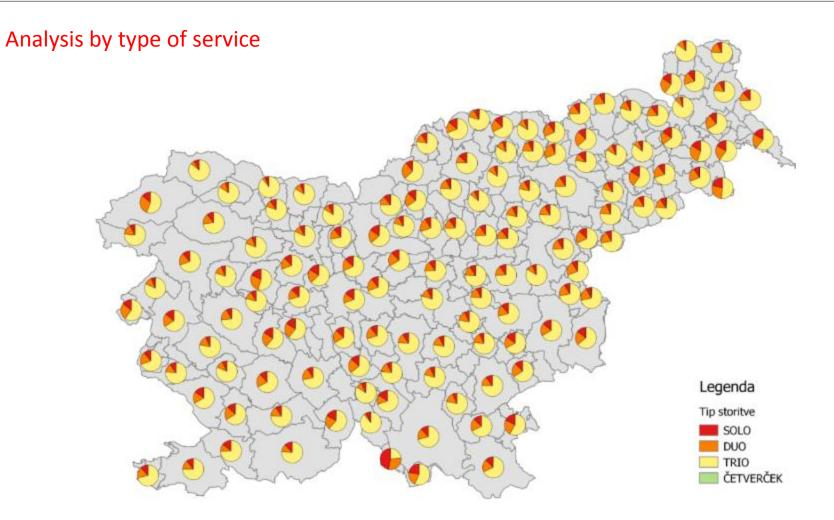






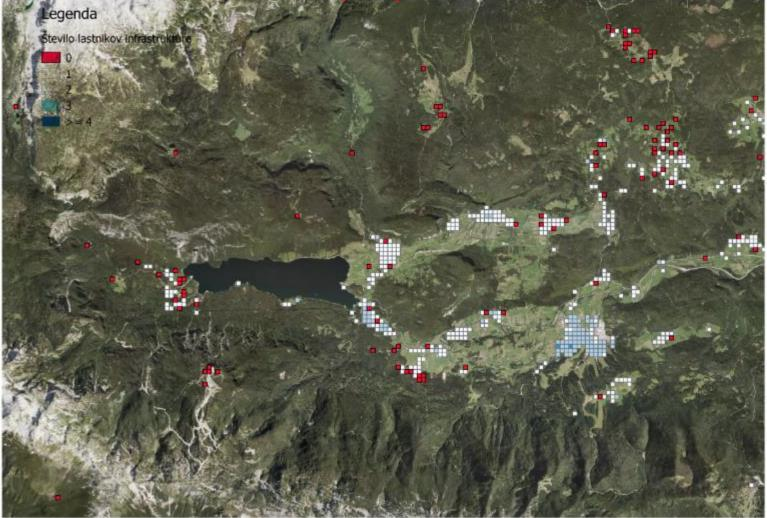




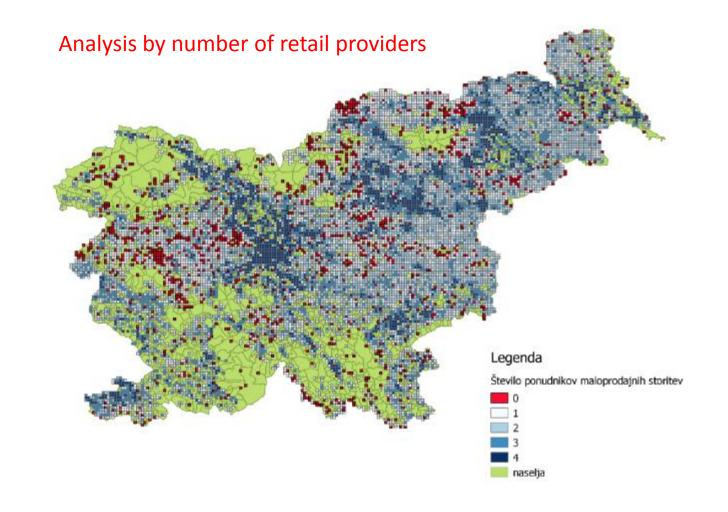




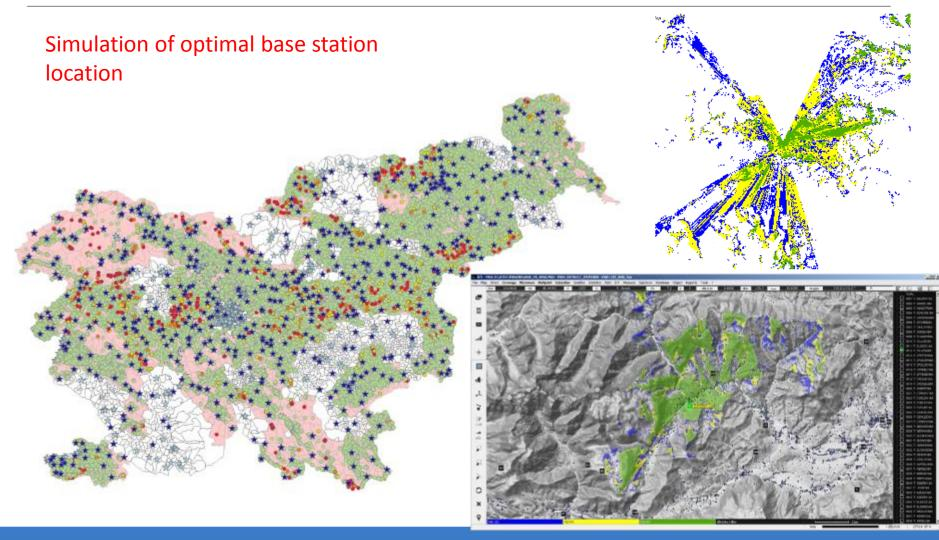
Analysis by number of owners





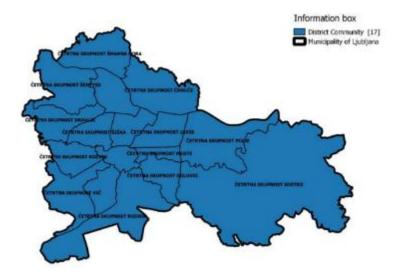


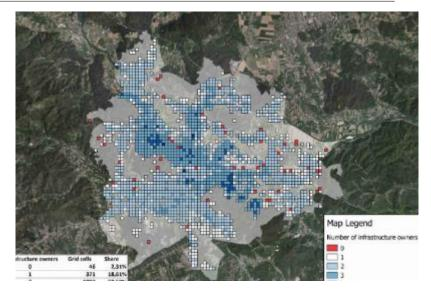


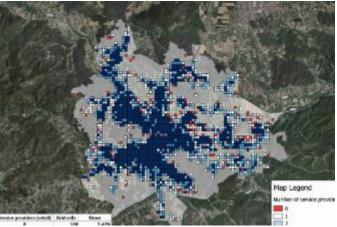




Study case - Ljubljana









# Thank you.

tanja.muha@akos-rs.si